

ESKOM

Terrestrial Ecology Screening Study for the Proposed 66kV Network Upgrade Project, Kuruman

Submitted to: Zitholele Consulting Building 1Maxwell Office Park Magwa Crescent West Waterfall City



Report Number: 1417112-13485-1

Distribution:

1 Copy - Zitholele Consulting

1 Copy - Golder Project Files

1 Copy - Golder Library







Table of Contents

1.0	INTRODUCTION1			
	1.1	Project Location	1	
	1.2	Project Description	1	
	1.2.1	Construction Activities - Assumptions	2	
2.0	TERM	S OF REFERENCE	3	
3.0	LEGIS	LATIVE FRAMEWORK	6	
4.0	METH	ODOLOGY	6	
	4.1	Literature Review Component	6	
	4.1.1	Vegetation Types and Flora Species	6	
	4.1.2	Fauna Characterisation	6	
	4.1.3	Alien Invasive Species	7	
	4.1.4	Species of Conservation Importance	7	
	4.2	Field Screening Methodology	7	
	4.2.1	Habitat Unit Sensitivity Analysis	8	
5.0	LIMITA	ATIONS OF STUDY	9	
6.0	BASEI	LINE ECOLOGICAL CHARACTERISATION	ç	
	6.1	General Biophysical Environment	ç	
	6.1.1	Savanna Biome	ç	
	6.1.2	Kuruman Thornveld (Mapping Unit SVk9)	9	
	6.1.3	Kuruman Mountain Bushveld (Mapping Unit SVk9)	10	
	6.1.4	Kathu Bushveld (Mapping Unit SVk12)	10	
	6.2	Conservation Context	13	
	6.3	General Ecological Setting	13	
	6.4	Flora Screening	13	
	6.4.1	General synopsis	13	
	6.4.2	Habitat Units	16	
	6.4.2.1	Open & Closed Thicket and Bushland	18	
	6.4.2.2	Open & Closed Mountain Shrubland	19	
	6.4.2.3	Ephemeral Drainage Lines	20	
	6.4.3	Flora Species of Conservation Importance	21	





	6.4.4	Alien Invasive Flora Species	22
	6.4.4.1	Legislative Framework	22
	6.4.4.2	Listed alien species recorded in the study area	24
	6.5	Fauna Assessment	24
	6.5.1	Mammals	24
	6.5.2	Birds	25
	6.5.3	Herpetofauna	28
7.0	IMPAC	T ASSESSMENT	30
	7.1	Impact Assessment Methodology	30
	7.1.1	Extent of the impact	30
	7.1.2	Duration of the impact	30
	7.1.3	Potential intensity of the impact	31
	7.1.4	Likelihood of the impact	31
	7.1.5	Cumulative Impacts	32
	7.1.6	Significance Assessment	32
	7.2	Impact Identification	33
	7.3	Impact Characterisation	33
	7.3.1	Primary Impact - Disturbance and fragmentation of natural habitat	33
	7.3.2	Secondary Impacts	33
	7.4	Comparative Corridor Evaluation	38
	7.5	Proposed Mitigation Measures	41
8.0	CONCI	LUSIONS AND RECOMMENDATIONS	
		ENCE	
3.0	IXEI EIX		······ 74
TAB	LES		
	_	er line corridor naming protocol	2
Table	e 2: Rati	ng of habitat sensitivity	8
Table	e 3: Flor	a species of conservation importance potentially occurring in the study area	21
Table	e 4: CAF	RA and/or NEMBA listed alien invasive species recorded in the study area	24
Table	e 5: Red	List and protected mammals occurring or potentially occurring in the study area	25
Table	e 6: Red	List and protected birds potentially occurring in the study area	26
		List and protected reptiles potentially occurring in the study area	
Table	e 8: Amp	phibians potentially occurring in the study area	29
Table	e 9: Crite	eria for the assessment of the extent of the impact	30





Table 10: Criteria for the rating of the duration of an impact	30
Table 11: Criteria for impact rating of potential intensity of a negative impact	31
Table 12: Criteria for the impact rating of potential intensity of a positive impact	31
Table 13: Criteria for the rating of the likelihood of the impact occurring	32
Table 14: Significance rating formulas	32
Table 15: Assessment scoring of ecological impacts identified for the construction phase	35
Table 16: Assessment scoring of ecological impacts identified for the operational phase	36
Table 17: Assessment scoring of ecological impacts identified for the decommissioning phase	37
Table 18: Corridor Evaluation	40
Table 19: Impacts and recommended mitigation measures	41
Figure 1: Regional location of the study area	,
Figure 2: Aerial image of the study area and surrounding landscape, showing the various power line alternatives	
Figure 3: Study area in relation to the Mucina & Rutherford (2006) vegetation types	
Figure 4: Classic fence-line contrast resulting from different land management practices	
Figure 5: Study area in relation to 2014 land cover data	
Figure 6: Vegetation growing under medium-sized power lines	
Figure 7: Vegetation growing under large-sized power line	
Figure 8: Broad habitat units recognised in the study area. Based on the delineations presented by Mucina &	
Rutherford (2006)	17
Figure 9: Open grassland form	19
Figure 10: Open bushveld form	19
Figure 11: Short, closed thicket form, dominated by Tarchonanthus camphoratus	19
Figure 12: Woodland form – note tall Acacia erioloba trees	19
Figure 13: Relatively open grassland with scattered woody species	20
Figure 14: Short closed shrubland occurring on rocky hillsides	20
Figure 15: Open, flat grass dominated drainage line fringed by trees	21
Figure 16: A flowing section of stream, exiting Kuruman to the north, is fringed by reeds and exotic invasive vegetation	21
Figure 17: Boscia albitrunca	22
Figure 18: Acacia haematoxylon	22
Figure 19: Boophane disticha	22
Figure 20: Acacia erioloba trees	22
Figure 21: Aardvark (Orycteropus afer) burrow recorded in study area	25
Figure 22: Small antelope pellets, either Steenbok (Raphicerus campestris) or Common Duiker (Sylvicapra grimmia) recorded in study area	25
Figure 23: Power line alternatives in relation to BirdLife South Africa's Bird Sensitivity Map	27





Figure 24: Puff Adder (Bitis arientans) recorded in study area in close proximity to the Moffat Substation to Valley Substation power line route alternatives	29
Figure 25: A dead Rock Monitor (Varanus albigularis) noted along the R31 in study area	29
Figure 26: Sociable Weaver (Philetairus socius) nest recorded during the field screening. These are sensitive features and should be avoided during vegetation clearing	34

APPENDICES

APPENDIX A

Plant species recorded in the relevant QDS according to SANBI's POSA Database

APPENDIX B

Mammals potentially occurring in the study area.

APPENDIX C

Birds previously recorded in the study area according to data presented by the SABAP2.

APPENDIX D

Herpetofauna potentially occurring in the study area.

APPENDIX E

Document Limitations



1.0 INTRODUCTION

Golder Associates Africa (Pty) Ltd was appointed by Zitholele Consulting to conduct a Terrestrial Ecology Screening Study of proposed activities associated with Eskom's 66 kV Power Line Upgrade Project, in the Kuruman district of the Northern Cape, South Africa.

The study focused on presenting a high level ecological characterisation of the proposed project site, with a view to identifying and assessing potential negative ecological impacts associated with the proposed project activities. This report details the findings and recommendations of the ecological screening study.

1.1 Project Location

The project is located in the Northern Cape, and extends from the mining town Hotazel in the north to Kuruman, and then runs in a south-westward direction to Kathu (Figure 1). Apart from the aforementioned towns, various other residential settlements and occasional mines, the area remains in a natural, relatively undisturbed condition. A prominent feature in the region is the Kuruman Mountain chain, which runs on a north-west to south-east axis through the study area. Refer to Figure 2 for an aerial image of the study area showing the various power line route alternatives.

1.2 Project Description

The proposed electricity infrastructure upgrade project includes the following components:

- Upgrade of the existing 66 kV network to a 132 kV network between Hotazel Substation and Valley Substation south of Kuruman. Upgrading will include:
 - Construction of a 132kV Eldoret, Riries, Moffat and Valley substation next to existing 66kV substations:
 - Expansion of the existing Hotazel Substation;
 - Construction of a new Gamohaan substation between Riries substation and existing Mothibistad switching station;
 - Construction of a 132kV Mothibistad substation next to existing Mohibistad switching station;
 - Construction of 132kV power line between Hotazel Substation and Valley Substation.
- Construction of a new 132 kV power line between the Valley Substation to the newly authorised Sekgame Switching Station, just south of Kathu.
- Decommission the existing 66kV network between Hotazel and Valley Substations. This will include decommissioning of:
 - Existing 66kV infrastructure at the Hotazel substation;
 - Existing 66kV Eldoret, Riries, Asbes, Moffat and Valley substations;
 - Existing Mothibistad switching station;
 - Existing 66kV wooden pole power lines between Hotazel and Valley substations.

It is noted that in order to continue power supply, the exiting 66 kV power lines will only be decommissioned after the installation of the upgraded 132 kV power lines. As such, it has been indicated that the proposed power lines will not necessarily be located within or immediately adjacent to the existing power line servitudes.

Table 1 provides the naming protocol of the different power line stretches and routes alternatives adopted for the environmental authorisation project.





Table 1: Power line corridor naming protocol

No.	Power line Sections	Naming of alternatives between substations
1.	Upgrade - Hotazel Substation to Eldoret Substation	Hot-Eldo Alt 1 (16 km) Hot-Eldo Alt 2 (15 km)
2.	Upgrade - Eldoret Substation to Riries Substation	Eldo-Rir Alt 1 (19 km) Eldo-Rir Alt 2 (17 km) Eldo-Rir Alt 3 (27 km)
3.	Upgrade - Riries Substation to Gamohaan Substation	Rir-Gamo Alt 1 (18 km) Rir-Gamo Alt 2 (21 km)
4.	Upgrade - Gamohaan Substation to Mothibistat Substation	Gamo-Mothi Alt 1 (14 km) Gamo-Mothi Alt 2 (13 km)
5.	Upgrade - Mothibistat Substation to Moffat Substation	Mothi-Moffat Alt 1 (11 km) Mothi-Moffat Alt 2 (13 km)
6.	Upgrade - Moffat Substation to Valley Substation	Moffat-Valley Alt 1 (38 km) Moffat-Valley Alt 2 (30 km)
7.	New - Valley Substation to Sekgame Substation	Valley-Sekg Alt 1 (40 km) Valley-Sekg Alt 2 (41 km) Valley-Sekg Alt 3 (21 km) Valley-Sekg Alt 4 (40 km)

1.2.1 Construction Activities - Assumptions

Zitholele Consulting have indicated that the following assumptions have been made *viz*. construction phase activities. These have been considered during the impact assessment component:

- Construction camps will be sited in areas where least disturbance to potentially sensitive environments will be caused;
- Where no existing access tracks exist, access tracks will be clearly demarcated. Vegetation within the demarcated access tracks will be removed, to allow large construction vehicles to gain access the proposed servitude.
- The proposed route corridors are 1 km wide, of which a 31 meter wide servitude is required for the proposed 132kV power line. Trees and shrubs will be cleared where required along the entire length of the servitude for access, erection of the pylons and stringing of the conductor;
- During construction the route will be surveyed, pegged and the soil nominations undertaken for each of the potential pylon foundations;
- Foundations will be laid for the footings of the pylons. The foundations for the pylons will be excavated followed by the reinforcing thereof and finally the concreting of the foundations. The concrete will have to be transported by concrete cement mixer trucks to the required locations.
- The towers will be erected in stages. After the foundations and footings have been installed the construction team will transport the various steel parts of the towers to the site and start erection of the pylons. This process requires manual labour to layout and assemble the towers on the ground. Mobile cranes are used to lift and erect the towers onto their foundations;
- Following the placement of the towers, the conductors and the earth or shield wire will be strung between the towers. Subsequent to completing the stringing of the power line, the power line will be tested prior to being commissioned.





2.0 TERMS OF REFERENCE

The principle aim of the screening study is to provide a high level ecological characterisation of the proposed project site. Specific objectives are therefore to:

- Provide a broad baseline ecological description of the study area;
- Identify habitats (e.g. ridge) or species (e.g. Red Data and protected) of conservation importance or sensitivity;
- Identify potential direct and indirect environmental impacts, associated with the proposed power line, and recommend relevant mitigation and management measures; and
- Provide recommendations for additional, more targeted specialist ecology assessments if required.





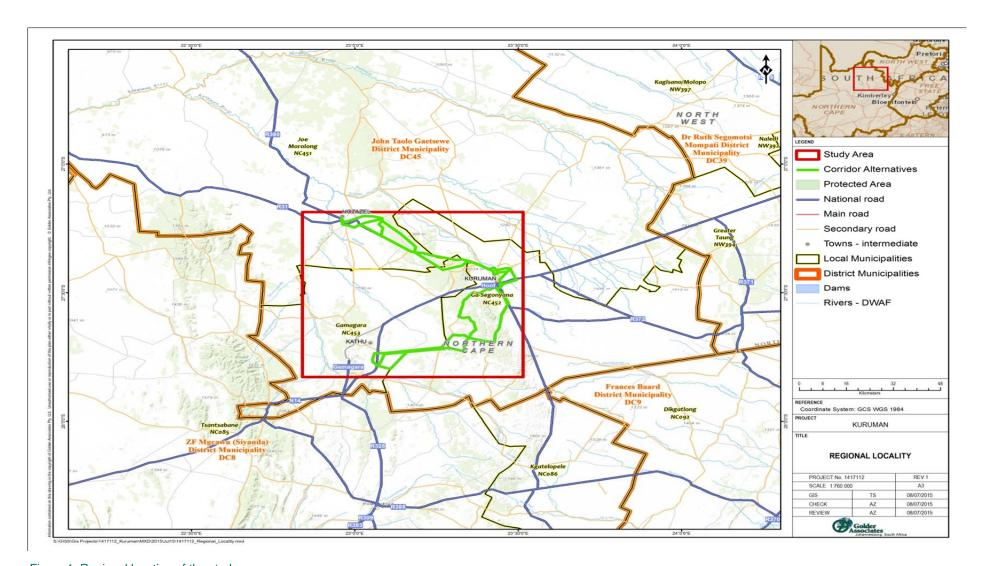


Figure 1: Regional location of the study area





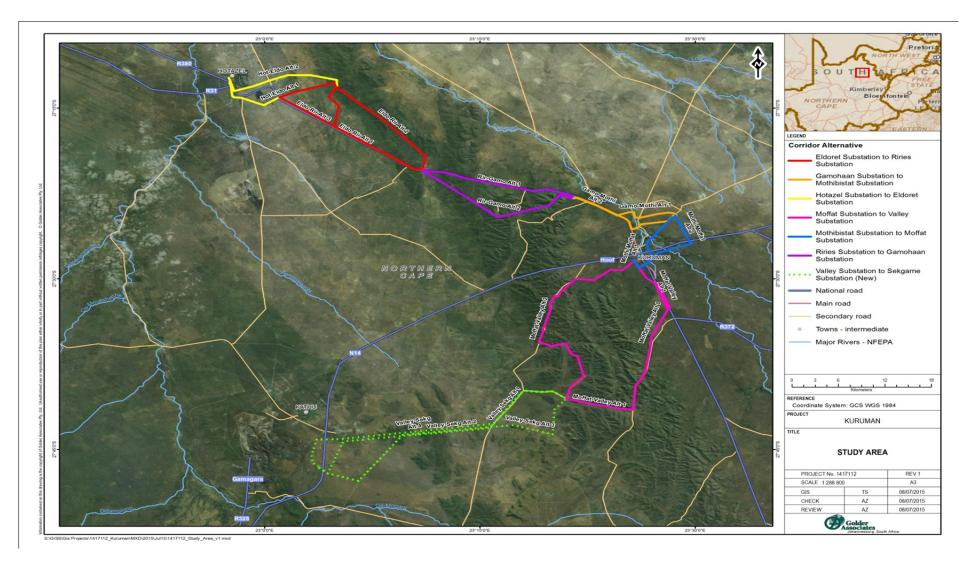


Figure 2: Aerial image of the study area and surrounding landscape, showing the various power line alternatives



3.0 LEGISLATIVE FRAMEWORK

The following national and provincial legislation were consulted during the completion of the Terrestrial Ecology Screening Study:

- National Environmental Management Act (Act No. 107 of 1998) (NEMA);
- National Environmental Management: Biodiversity Act (Act No. 10 of 2004) (NEMBA), specifically with reference to:
 - Threatened or Protected Species List (April 2013);
 - Alien and Invasive Species Lists (August 2014);
 - National List of Ecosystems that are Threatened and in need of Protection (December 2011);
- Environmental Conservation Act (CARA) (Act No. 73 of 1989);
- National Forests Act (Act No. 84 of 1998); and
- Northern Cape Conservation Act (Act No. 9 of 2009), specifically concerning Specially Protected and Protected flora and fauna species as listed under Schedule 1 and 2 of Chapter 12.

4.0 METHODOLOGY

The terrestrial ecology screening study consisted of three components; a desktop literature review or screening component, a field programme and an impact assessment component. The tasks associated with each component are summarised below (see Section 5.0: Limitations of Study):

4.1 Literature Review Component

To establish a baseline ecological characterisation of the study area, the following tasks were undertaken at a desktop level prior to undertaking a field visit:

4.1.1 Vegetation Types and Flora Species

- A biome level description was obtained from Scholes & Walker (1993). General vegetation type descriptions relevant to the study area were obtained by consulting Mucina & Rutherford (2006).;
- The formal conservation context of the region at a national level was established in terms of the National List of Threatened Ecosystems (NEMBA, 2011); and
- Potential flora species likely to occur in the study area were based on existing records for the 2722BB, 2723AA, 2723AC, 2723AD, 2723CB, 2723CA, and 2723CC Quarter Degree Squares (QDS) as presented by South African National Biodiversity Institute's (SANBI) Plant of South Africa (POSA) database.

For full references for the cited literature and databases, refer to Section 9.0.

4.1.2 Fauna Characterisation

Mammals

A list of expected mammal species was compiled by consulting Stuart & Stuart (2007) and MammalMAP (Animal Demographic Unit, 2011).

Birds

A list of expected bird species was compiled based on the South African Bird Atlas Project 2 (SABAP 2) list of birds previously recorded in relevant QDS's.



Herpetofauna (reptiles and amphibians)

Expected reptile and amphibian species lists were compiled by consulting various field guides including Branch (1994), Alexander & Marais (2010) and Bates *et al.*(2014) for reptiles and Minter *et al.* (2004) and Du Preez & Carruthers (2009) for amphibian species. Data were also sourced from the Animal Demographic Unit's (2011) ReptileMAP and FrogMAP.

For full references for the cited literature and databases, refer to Section 9.0.

4.1.3 Alien Invasive Species

South African legislation concerning exotic invasive species that were considered for this study includes:

- The Conservation of Agricultural Resources Act (CARA) (No. 43 of 1983) as amended; and
- The National Environmental Management: Biodiversity Act (NEMBA) (2004) (No. 10 of 2004), 1st August 2014 listings.

4.1.4 Species of Conservation Importance

- International Union for the Conservation of Nature (IUCN) Red List of Threatened Species Regional/National Statuses, as per:
 - Red List of South African Plants Version (SANBI, version 2014.1, online);
 - Red Data Book of Mammals of South Africa (Friedmann & Daly 2004);
 - Regional Red List for Birds of South Africa, Lesotho and Swaziland (Birdlife South Africa, 2014, online);
 - Atlas and Red List of the Reptiles of South Africa, Lesotho and Swaziland (Bates, et al., 2014);
 - Atlas and Red Data Book of the Frogs of South Africa, Lesotho and Swaziland (Minter et al. 2004).
- National Environmental Management: Biodiversity Act (NEMBA) (Act No. 10 of 2004) Threatened or Protected Species List (Notice 389 of 2013) (NEMBA TOPS List 2013);
- National Forests Act (Act No. 84 of 1998) List of Protected Tree Species; and
- Northern Cape Conservation Act (Act No. 9 of 2009) Lists of Specially Protected and Protected Species.

4.2 Field Screening Methodology

Considering the extent of the study area, the field visit focused on a conducting high-level screening assessment of the project area to augment the findings of the desktop literature review. Primary aspects that were considered include general habitat characteristics and condition. The field visit was conducted from the 30th March to 3rd April 2015, and the following field screening techniques were followed:

- Points along the various proposed power line corridors were visited for field screening. Sampling points were chosen based on accessibility and to ground-truth potential representative habitat forms, as identified using satellite imagery
- At each sampling point, a transect line was walked and flora species encountered were recorded and general notes on dominance/abundance and vegetation structure were made. Notes on topography, soil condition and habitat condition, including disturbances were also recorded.
- Fauna screening was limited to passive surveying only. Fauna species presence was based on:
 - Opportunistic encounters in the study area;





- Evidence of their presence in the form of feeding signs, spoor, burrows, nests faeces; and
- Anecdotal evidence provided by local farmers and land users.

4.2.1 Habitat Unit Sensitivity Analysis

Habitat sensitivity was determined by subjectively assessing the ecological integrity/vulnerability and conservation importance/irreplaceability of identified habitat units in the study area, based on the results of the field programme and on information gathered during the literature review. The indices and attributes described in Table 2 were developed by Golder Associates Africa and used to guide the analysis.

Table 2: Rating of habitat sensitivity

	Ecological Integrity / Vulnerability	Conservation Importance / Irreplaceability
НІСН	Habitats of high ecological integrity have compositional, structural and functional characteristics that are close to the natural/sustainable state (i.e. reference conditions). As such, they have a combination of the following attributes: Key flora and faunal indictors are present or highly likely to be present. Large habitat patch that is mostly unfragmented and has a high level of connectivity to adjacent natural habitat patches. Has little to no evidence of anthropogenic disturbances (pollution, earth works, etc.). Little or no alien invasive species establishment Habitats of moderate ecological integrity have a combination of the following attributes: Moderate levels of anthropogenic disturbance.	Habitats of high conservation importance or irreplaceability have one or a combination of the following attributes: Pristine or relatively undisturbed habitat displaying high species richness. Areas playing an important functional role in ecological processes at a landscape scale (e.g. high levels of connectivity, source patches, water attenuation, etc.). Niche or relatively rare/unique habitat within the landscape which contributes to overall habitat heterogeneity. Areas designated by provincial or national authorities as of high conservation importance, sensitivity or irreplaceability. Areas with confirmed presence or high probability of occurrence of Red List and/or protected species. Habitats of moderate conservation importance have a combination of the following attributes: Intermediate levels of species richness.
MODERATE	Despite disturbances, habitat maintains much of the same functional attributes as areas in a natural/sustainable state.	species as determined by critical habitat assessments. Disturbed areas that are situated adjacent to habitat of high ecological integrity and/or conservation importance and therefore may play a role as an ecological support area.
LOW	Habitats of low ecological integrity have a combination of the following attributes: Severely modified from natural state as a consequence of anthropogenic activities, with poor species richness and all or most key flora and fauna indicators absent. Highly fragmented areas, with little or no connectivity to adjacent natural habitat. High incidence of alien species establishment. Successful rehabilitation may restore some degree of habitat integrity.	Habitats of low conservation importance are typically transformed or highly disturbed, with little or no ecological integrity. These areas are species poor and in their current form play little role in ecological processes and thus cannot contribute toward biodiversity conservation.
Negligible	Completely transformed or developed areas with no natural habitat remaining and no scope for rehabilitation.	Completely transformed or developed areas with no natural habitat remaining and no scope for rehabilitation.



5.0 LIMITATIONS OF STUDY

The terrestrial ecology screening report should be read with the following limitations in mind:

- The field visit comprised one screening visit only. This was undertaken during the early dry season when many plants are dormant or not readily identifiable; and
- No intensive quantitative flora and fauna sampling was undertaken as part of the work scope. The field visit was aimed at ground-truthing the findings of the desktop literature review and to provide a high-level ecological characterisation of the study area and identify any specific sites/species of potential concern.

6.0 BASELINE ECOLOGICAL CHARACTERISATION

6.1 General Biophysical Environment

The study area is located in the savanna biome and comprises elements of five vegetation types, as delineated by Mucina & Rutherford (2006); namely Kuruman Thornveld (Mapping Unit SVk9), Kuruman Mountain Bushveld (Mapping Unit SVk10), Kathu Bushveld (Mapping Unit SVk12) (Figure 3). The characteristics of the savanna biome and the relevant vegetation types are discussed below:

6.1.1 Savanna Biome

The savanna biome is the largest in South Africa, covering approximately 35% of the country's land surface (Scholes & Walker, 1993). Savannas are characterised by a dominant grass layer, over-topped by a discontinuous, but distinct woody plant layer. Compositionally, Africa's savannas are distinguished as either fine-leafed savannas or broad-leafed savannas, based primarily on the fertility of the underlying substrate (Scholes & Walker, 1993).

Fine-leafed savannas typically occur on nutrient rich soils and are dominated by microphyllous woody species of the *Mimosaceae* family (common genera; *Acacia* & *Albizia*) and a productive, diverse herbaceous layer, dominated by grasses (Scholes & Walker, 1993). These savannas can support a high population of grazing and browsing herbivores. Conversely, broad-leafed savannas usually occur on nutrient poor soils and are dominated by macrophyllous woody species, from the *Combretaceae* family (common genera; *Combretum* & *Terminalia*). Compared to fine-leafed savannas, broad-leafed savannas are less productive and support a lower herbivore biomass (Scholes & Walker, 1993).

Primary determinants of savanna composition, structure and functioning include fire, a distinct seasonal climate, substrate type, as well as browsing and grazing by large herbivores (Scholes & Walker, 1993).

6.1.2 Kuruman Thornveld (Mapping Unit SVk9)

Kuruman Thornveld extends on the flats to the west of the Kuruman Hills, from Danielskuil in the south to Tsing and Dewar in the north (Mucina & Rutherford, 2006).

Vegetation and landscape features

Topography is characterised flat rocky plains with sloping hills and according to Mucina & Rutherford (2006), Kuruman Thornveld comprises a well-developed, closed shrub layer and a defined, yet open tree stratum.

Climate

Rain falls mainly in summer and autumn and ranges from 300 – 450 mm per year. Frost is frequent in winters, with temperatures dropping to -3.3°C. The average maximum day-time temperature for Kuruman is 35.9 (Mucina & Rutherford, 2006).

Important plant taxa

Based on Mucina & Rutherford's (2006) vegetation classification, important plant taxa are those species that have a high abundance, a frequent occurrence (not being particularly abundant) or are prominent in the landscape within a particular vegetation type. They note the following species are important taxa in the Ngongoni Veld vegetation type:



Trees: Acacia erioloba, Acacia mellifera and Boscia albitrunca.

Shrubs: Grewia flava, Lycium hirsutum, Tarchonanthus camphoratus, Gymnosporia buxifolia, Acacia hebeclada, Monechma divaricatum, Gnidia polycephala, Helichrysum zeyheri, Hermannia comosa, Pentzia calcarea, Plinthus sericeus and Elephantorrhiza elephantina.

Grasses: Aristida meridionalis, Aristida stipata, Eragrostis lehmanniana, Eragrostis echinochloidea, Melinis repens.

Herbs: Dicoma schinzii, Gisekia africana, Harpagophytum procumbens, Indigofera daleoides, Limeum fenestratum, Nolletia ciliaris, Seddera capensis, Tripteris aghillana and Vahlia capensis.

6.1.3 Kuruman Mountain Bushveld (Mapping Unit SVk9)

Kuruman Mountain Bushveld occurs from the Abestos Mountains to the south- and north-west of Griekwastad, along the Kuruman Mountains past Kuruman town and re-emerging as isolated hills around Pomfret. (Mucina & Rutherford, 2006).

Vegetation and landscape features

The vegetation is characterised by open shrubveld, with a well-developed grass layer. Topography comprises generally shallow rolling hills and hill pediment areas (Mucina & Rutherford, 2006).

Important plant taxa

The following species are important taxa in Kuruman Mountain Bushveld, as per Mucina & Rutherford (2006):

Trees and Shrubs: Rhus lancea, Diospyros austro-africana, Euclea crispa, Euclea undulata, Olea europaea, Rhus pyroides, Rhus tridactyla, Tarchonanthus camphoratus, Tephrosia longipes, Rhus ciliata, Amphiglossa triflora, Anthospermum rigidum, Gomphocarpus fruticosus, Helichrysum zeyheri, Lantana rugosa and Wahlenbergia nodosa.

Grasses: Andropogon chinensis, Andropogon schirensis, Anthephora pubescens, Aristida congesta, Digitaria eriantha, Themeda triandra, Triraphis andropogonoides, Aristida diffusa, Brachiaria nigropedata, Cymbopogon caesius, Diheteropogon amplectens, Elionurus muticus, Eragrostis chloromelas, Heteropogon contortus, Schizachyrium sanguineum and Melinis repens.

Herbs: Dicoma anomala, Dicoma schinzii, Geigeria ornativa, Helichrysum cerastioides, Heliotropium strigosum, Hibiscus marlothianus, Kohautia cynanchica, Kyphocarpa angustifolia, Boophane disticha and Pallaea calomelanos.

Endemic taxa: Euphorbia planiceps

6.1.4 Kathu Bushveld (Mapping Unit SVk12)

This vegetation type occurs on the plains from Kathu and Dibeng through to Hotazel and onward to the Botswana border (Mucina & Rutherford, 2006).

Vegetation and Landscape features

Kathu Bushveld comprises medium to tall tree savanna, mostly consisting of *Acacia erioloba* and *Boscia albitrunca*. The shrub layer is dominated by *Acacia mellifera*, *Diospyros lycioides* and Lycium hirsutum, while the field layer is noticeably variable in cover (Mucina & Rutherford, 2006).

Important Plant Taxa

The following are important taxa in the Kathu Bushveld vegetation type, as per Mucina & Rutherford (2006):

Trees: Acacia erioloba, Acacia mellifera, Terminalia sericea and Boscia albitrunca





Shrubs: Diospyros lycioides, Dichrostachys cinerea, Grewia flava, Gymnosporia buxifolia, Rhigozum brevispinosum, Aptosimum decumbens, Grewia retinervis, Nolletia arenosa, Sida cordifolia and Tragia dioica.

Grasses: Aristida meridionalis, Brachiaria nigropedata, Centropodia glauca, Eragrostis lehmanniana, Schmidtia pappophoroides, Stipagrostis ciliata, Aristida congesta, Eragrostis biflora, Eragrostis chloromelas, Eragrostis heteromera, Eragrostis pallens, Melinis repens, Schmidtia kalahariensis, Stipagrostis uniplumis and Tragus berteronianus.

Herbs: Acrotome inflata, Erlangea misera, Gisekia africana, Heliotropium ciliatum, Hermbstaedtia fleckii, Hermbstaedtia odorata, Limeum fenestratum, Limeum viscosum, Leonotis platycarpa, Senna italica and Tribulus terrestris.



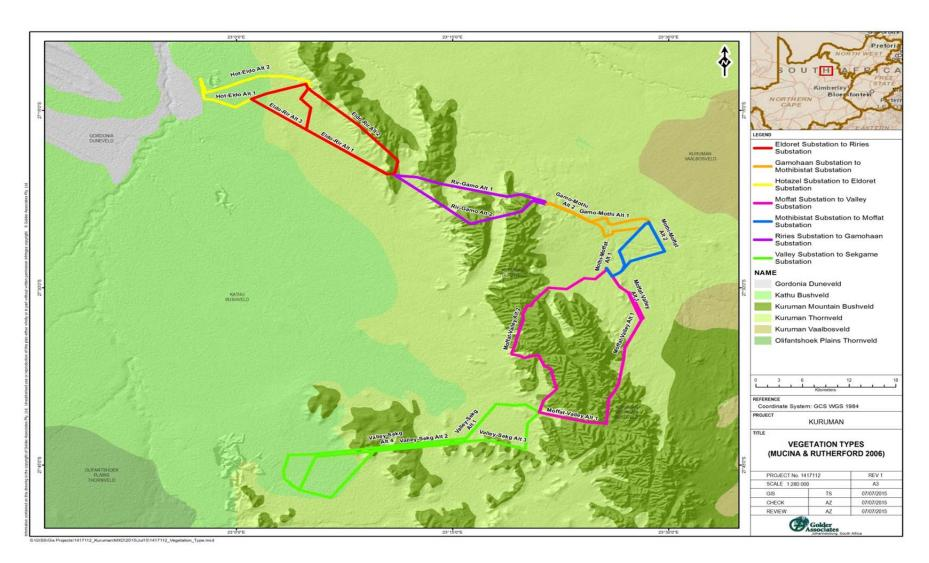


Figure 3: Study area in relation to the Mucina & Rutherford (2006) vegetation types



6.2 **Conservation Context**

According to Mucina & Rutherford (2006), the conservation status of Kuruman Thornveld, Kuruman Mountain Bushveld. Kathu Bushveld are all listed as Least Threatened.

From a flora perspective, the broader region falls under the Grigualand West Centre of Endemism¹. The centre comprises the Ghaap Plateau, Asbestos Hills, Kuruman Hills and Langeberg, and is considered a conservation priority at a provincial level as little is formally conserved.

Kathu Forest is located to the north of the town of Kathu. The forest is approximately 4000 ha and is characterised by a unique, almost closed-canopy woodland dominated by large Acacia erioloba trees. Acacia erioloba is a species of conservation importance (refer to Section 6.4.3) and the forest has been declared a protected woodland under Section 12 (1) (c) of the National Forests Act (Act No. 84 of 1998). Kathu Forest does not fall within any of the proposed power line corridors.

6.3 **General Ecological Setting**

6.4 Flora Screening

6.4.1 **General synopsis**

With an arid climate (< 100 mm to 400 mm rainfall per annum) limiting wide-scale crop production, much the Northern Cape Province remains undisturbed and comprises natural arid savanna (Anderson, 2000). The towns of Kuruman, Kathu and Hotazel are the main urban/commercial centres in the region, although several smaller human settlements are also present. Apart from the towns and settlements, mining operations around Kathu and Hotazel are only other sites of prominent habitat transformation in the landscape.

Outside of these areas, the study area comprises natural habitat partitioned into various farms. Farms are generally very large (>5000 ha - Anderson, 2000), and are actively managed. The most common land use activities are small livestock (goats and sheep) and game farming. Farms are typically enclosed and internally partitioned by fencing, which, most often takes the form of a standard livestock fence (height: 1.5 m) but can take the form of taller game fencing (height: 2.25 - 2.4 m).

Farmers manage their respective farms independently and control factors such as inter alia animal stocking rates, species mixes, grazing frequency and intensity, water provision and veld burning (sensu Tainton, 1999). Although the precise causal factors leading to bush encroachment remain poorly understood (sensu Ward 2005), it is generally agreed that these 'controlled' factors, in conjunction with rainfall and soils, act at varying intensities and combinationas to drive and shape vegetation characteristics across the landscape. As such, the ecological drivers from one farm to the next potentially differ, which can result in significant variations in vegetation characteristics between farms and between the different management 'camps' on a single farm.

¹ A centre of endemism is an area containing a particularly high number of range restricted species.







This phenomenon is often most noticeable at fence-lines, where a defined contrast exists between vegetation on either side of a fence – see Figure 4. Although this has significance at a fine scale, at a broader landscape scale these variations are less defining or important. However, they do limit the resolution at which detailed vegetation communities can be delineated across a large region, such as the study area. Be that as it may, 2014 land cover data recognises three main natural land covers in the study area, namely grassland, low shrubland and dense/open bush – these are shown in Figure 5.



Figure 4: Classic fence-line contrast resulting from different land management practices



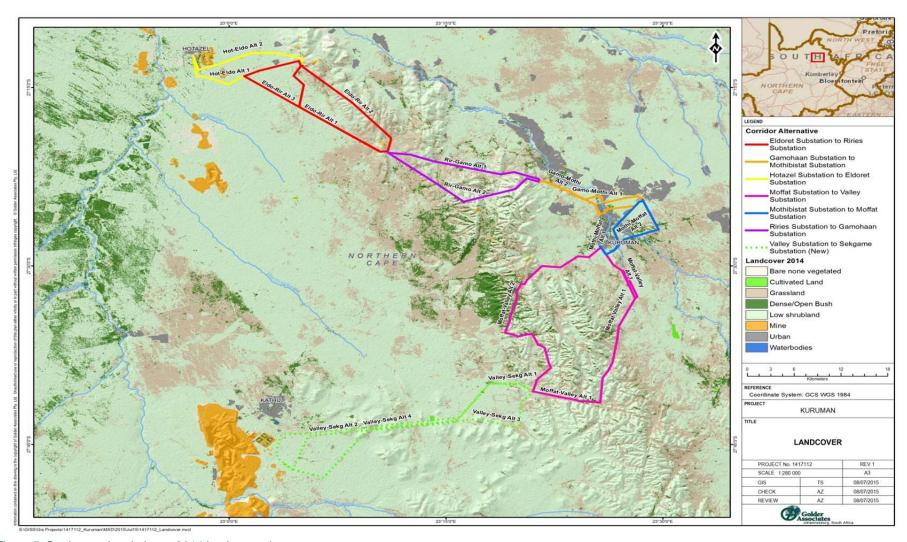


Figure 5: Study area in relation to 2014 land cover data





The field visit indicated that the vegetation growing below existing medium-sized power lines is generally in similar condition to adjacent vegetation (see Figure 6). This indicates that there was either a low level of disturbance when these power lines were erected, or alternatively, that vegetation recovered well after construction. Vegetation growing below large power line, however, is noticeably different from adjacent vegetation and characterised by dearth of woody vegetation, which has been cleared to prevent arcing (Figure 7).





Figure 6: Vegetation growing under medium-sized power lines

Figure 7: Vegetation growing under large-sized power line

6.4.2 Habitat Units

Notwithstanding inherent variations in vegetation between and within individual farms in the study area, three broad habitat units are recognised for the study area, namely:

- Open & Closed Thicket and Bushland;
- Open & Closed Mountain Shrubland; and
- Riparian Corridor.

A map showing the indicative spatial extent of the identified habitat units is provide in Figure 8 and high-level descriptions of each unit is provided in Sections 6.4.2.1 to 6.4.2.3.



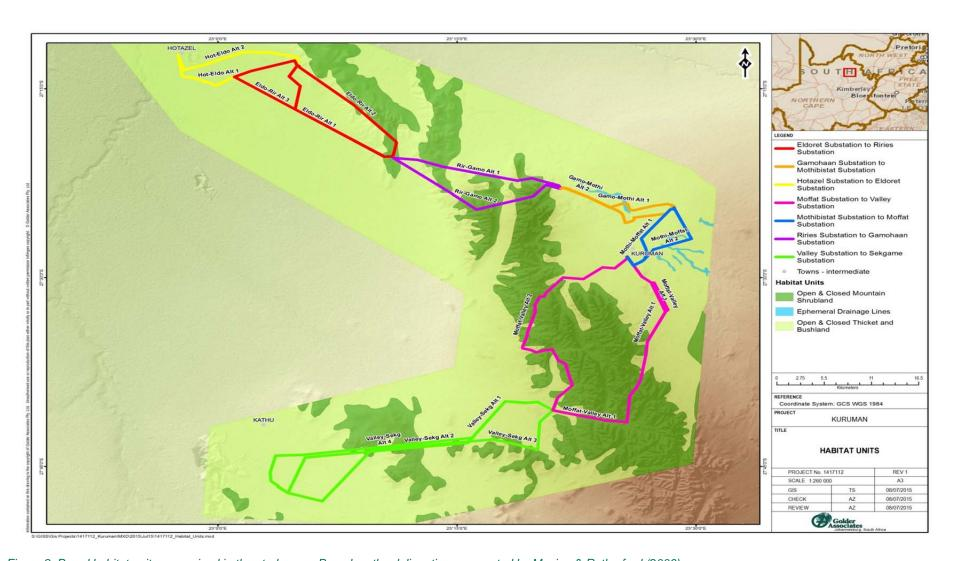


Figure 8: Broad habitat units recognised in the study area. Based on the delineations presented by Mucina & Rutherford (2006)



6.4.2.1 Open & Closed Thicket and Bushland

This habitat unit characterises the flat an undulating plains of the study area. The underlying soils tend to be deep, reddish brown wind-blown sands, with occasional calcrete extrusions. Structurally, this is a highly variable habitat unit, ranging from open grassland with sparse, scattered woody species to closed short-canopy thicket or tall canopy woodland. The most common form however, is an intermediate characterised by short open to closed bushland.

Refer to Figure 9 to Figure 12 for photos showing the various structural forms constituting the Open & Closed Thicket and Bushland habitat unit

In terms of composition, both broad-leaf and fine-leaf species co-dominate the woody component. Common broad-leaf species include *Tarchonanthus camphoratus* and *Grewia flava*, while *Acacia mellifera* and to a lesser extent *Acacia erioloba* are common fine-leaf species. The former two species grow as small trees or shrubs, typically between to 2 to 3 m in height, while *Acacia erioloba* generally grow as medium to large trees that are often the sole species represented in the tall-tree size class.

Other woody species recorded during the field survey in this habitat unit include Acacia haematoxylon, Acacia hebeclada var. hebeclada, Acacia karroo, Aloe grandidentata, Asparagus suaveolens, Asparagus sp., Boscia albitrunca, Diospyros lycioides, Ehretia rigida, Elephantorrhiza elephantina, Eucalyptus sp., Gymnosporia buxifolia, Lebeckia macrantha, Opuntia ficus-indica, Prosopis glandulosa*, Rhigozum obovatum, Rhigozum trichotomum, Searsia burchellii, Searsia ciliata, Searsia lancea, Terminalia sericea and Ziziphus mucronata.

The herbaceous layer in this habitat unit is generally well-developed and dominated by grasses. Areas with little herbaceous were noted and these are attributed to heavy grazing. Grasses recorded include a mixture of tall and medium sized species such as *inter alia*, *Aristida adscensionis*, *Aristida congesta* var. *congesta*, *Aristida diffusa*, *Aristida meridionalis*, *Cenchrus ciliaris*, *Eragrostis echinochloidea*, *Eragrostis lehmanniana*, *Eragrostis pallens*, *Eragrostis rigidior*, *Eragrostis trichophora*, *Fingerhuthia africana*, *Cymbopogon* sp., *Melinis repens*, *Pogonarthria squarrosa*, *Schmidtia pappophoroides*, *Sporobolus fimbriatus*, *Stipagrostis ciliata*, *Stipagrostis uniplumis* and *Themeda triandra*.

Forbs recorded include amongst others Barleria sp., Blepharis marginata, Blepharis sp., Boophane disticha, Cleome sp., Cucumis sp., Geigeria ornativa, Gomphocarpus fruticosus, Gomphrena celosioides, Harpagophytum procumbens, Helichrysum aureonitens, Helichrysum zeyheri, Heliotropium sp., Hermannia comosa, Hermbstaedtia fleckii, Indigofera daleoides, Kyphocarpa angustifolia, Ledebouria sp., Melhania virescens, Nolletia ciliaris, Pentzia calcarea, Salsola aphylla, Sarcostemma pearsonii, Schkuhria pinnata*, Selago densiflora, Senna italica, Sida cordifolia, Solanum sp., Tribulus terrestris and Verbesina encelioides.

Species of conservation importance recorded in the habitat unit include *Acacia erioloba, Acacia haematoxylon, Boscia albitrunca* and *Boophane disticha* – refer to Section 4.1.4: Species of Conservation Importance. *Acacia erioloba* were recorded common in this habitat unit throughout the study area. *Boscia albitrunca* was also fairly widespread, but was only noticeably prevalent along the Eldo-Rir Alternative routes, while *Acacia haematoxylon* was generally only abundant around Hotazel.

Apart from localised sites of disturbance and numerous farm fences that partition the landscape, the Open & Closed Thicket and Bushland habitat unit remains in good ecological condition, with a high level of habitat connectivity high. These areas provide valuable habitat for flora and fauna. Accordingly, the ecological integrity and conservation importance of this habitat unit are both High.

September 2015 Report No. 1417112-13485-1









Figure 9: Open grassland form

Figure 10: Open bushveld form







Figure 12: Woodland form – note tall Acacia erioloba trees

6.4.2.2 Open & Closed Mountain Shrubland

The Open & Closed Mountain Shrubland habitat unit is found on the rolling hills and slopes of the Kuruman Mountains. These mountains run on a north-west to south-east orientation and dominate the central axis of the study area. Soils tend to be shallow, dark red and brown, and are typically very rocky. Like the Open & Closed Thicket and Bushland habitat unit, this habitat unit has a highly variable structure, grading from relatively open short grassland (Figure 13) to densely-closed thicket or shrubland, with an average height of about 2.5 to 3 m (Figure 14).

Common woody species in this habitat unit also include *Acacia mellifera, Grewia flava* and *Tarchonanthus camphoratus*. Other woody species recorded in this habitat unit include *Acacia erioloba, Acacia hebeclada* var. *hebeclada, Acacia karroo,* Aloe hereroensis, *Asparagus* spp., *Boscia albitrunca,* Diospyros austro-africana, *Diospyros lycioides, Ehretia rigida, Euclea crispa, Euclea undulata, Elephantorrhiza elephantina,* Ficus cordata, *Gymnosporia buxifolia,* Lantana rugosa, *Lebeckia macrantha,* Opuntia ficus-indica*, *Prosopis glandulosa*, Rhigozum brevispinosum, Rhigozum obovatum, Rhigozum trichotomum, Searsia burchellii, Searsia ciliata* and *Ziziphus mucronata.*

The herbaceous layer in this habitat unit is generally poorly developed and these areas are probably quickly overgrazed. Grasses recorded include *inter alia*, *Aristida adscensionis*, *Aristida congesta* var. barbicollis, Aristida congesta var. congesta, Aristida diffusa, Aristida meridionalis, Brachiaria nigropedata, Cenchrus ciliaris, Chrysopogon serrulatus, Digitaria sp., Elionurus muticus, Enneapogon cenchroides, Eragrostis lehmanniana, Eragrostis trichophora, Diheteropogon amplectens Fingerhuthia africana, Cymbopogon sp., Cymbopogon excavatus, Melinis repens, Microchloa caffra,

September 2015



Pogonarthria squarrosa, Schmidtia pappophoroides, Stipagrostis uniplumis, Themeda triandra, Tricholaena grandiglumis and Triraphis andropogonoides. Forbs recorded include Blepharis marginata, Blepharis sp., Chamaecrista sp., Chascanum pinnatifidum, Crassula sp., Cucumis sp., Geigeria ornativa, Gisekia africana var. africana, Gomphocarpus fruticosus, Gomphrena celosioides, Helichrysum aureonitens, Helichrysum zeyheri, Heliotropium spp., Hermannia comosa, Hermannia sp., Indigofera daleoides, Kohautia cynanchica, Kyphocarpa angustifolia, Ledebouria sp., Nolletia ciliaris, Pentzia calcarea, Sarcostemma pearsonii, Senna italica, Sida cordifolia and Tribulus terrestris.

The Open & Closed Mountain Shrubland habitat unit is in good ecological condition and provides valuable habitat for flora and fauna. Species of conservation importance recorded include *Acacia erioloba* and *Boscia albitrunca*. The ecological integrity and conservation importance of this habitat unit are both High.





Figure 13: Relatively open grassland with scattered woody species.

Figure 14: Short closed shrubland occurring on rocky hillsides.

6.4.2.3 Ephemeral Drainage Lines

Several drainage lines are located in the vicinity of Kuruman. They are generally characterised by an open, flat channel, dominated by short grasses and fringed by tall (>5 m) woody vegetation (Figure 15). The transition from tall drainage corridor woody vegetation to dry terrestrial shrubland is generally abrupt. For the most part the drainage lines appear to be ephemeral, and probably only exhibit surface flow after heavy rains. This notwithstanding, flowing surface water was noted along a well-channelled stream that exits Kuruman to the north (Figure 16).

The creeping grass *Cynodon dactylon* dominates the vegetation of the inner drainage line corridor. In some areas heavy grazing by cattle, goats and sheep have created very short, grazing lawns. Other less abundant herbaceous species recorded in the drainage channel include the grass *Imperata cylindrica* and various *Cyperaceae* species. Woody vegetation forming the woodland fringe includes many of the same species that were noted in adjacent upland areas, such as *Acacia karroo, Acacia hebeclada* var. *hebeclada, Acacia mellifera, Grewia flava, Rhus lancea, Tarchonanthus camphoratus* and *Ziziphus mucronata*.

Drainage lines in residential areas were generally disturbed and often artificially canalised and used for crop growing. Alien invasive vegetation, such as *Melia azedarach* was common along the canalised portions of the natural drainage lines (Figure 16). The ecological integrity of this habitat unit is Moderate, but considering the role drainage lines have in the landscape their conservation importance is High.

20

September 2015









Figure 16: A flowing section of stream, exiting Kuruman to the north, is fringed by reeds and exotic invasive vegetation

6.4.3 Flora Species of Conservation Importance

Four plant species of conservation importance were recorded in the study area during the field survey. These are the trees *Acacia erioloba, Boscia albitrunca* and *Acacia haematoxylon* and the toxic bulb *Boophane disticha*. Refer to Figure 17 to Figure 20 for photos of species of conservation importance encountered in the study area.

All three tree species are listed as protected according to the National Forest Act (Act No. 84 of 1998), and *Acacia erioloba* and *Boophane disticha* are both listed as Declining on the regional IUCN Red List (2009) (Table 3). *Acacia erioloba* is particularly abundant throughout the entire the study area, while *Boscia albitrunca* and *Acacia haematoxylon* were most abundant in the vicinity of Hotazel. *Boophane disticha* was only recorded at a few localities in the study area.

As per the South African Biodiversity Institute's POSA database of species recorded in the relevant QDS, an additional three species of conservation importance may potentially occur in the study area – see Table 3. For a list of all species recorded in the relevant QDS as per the POSA database refer to APPENDIX A.

Table 3: Flora species of conservation importance potentially occurring in the study area

Species	IUCN (2009) – Regional Status	NEMBA TOPS List (2013)	Protected Tree Species (National Forest Act No. 84 of 1998)	Northern Cape – Specially Protected Species (1999)
Acacia erioloba	Declining	-	Protected	-
Cleome conrathii	Near Threatened	-	-	-
Drimia sanguinea	Near Threatened	-	-	-
Boscia albitrunca	-	-	Protected	-
Acacia haematoxylon	-	-	Protected	-
Pelargonium myrrhifolium var. myrrhifolium	-	-	-	Specially Protected
Boophane disticha	Declining	-	-	-

September 2015





Figure 17: Boscia albitrunca



Figure 18: Acacia haematoxylon



Figure 19: Boophane disticha



Figure 20: Acacia erioloba trees

Alien Invasive Flora Species

Exotic or alien plants are species that occur outside their historic geographic range. In most instances they have been introduced by humans owing to their economic and/or ornamental value. Although many exotic species such as common agricultural and garden plants, are unable to propagate without human intervention (Bromilow, 2010), certain species are able to survive and reproduce under natural conditions. These 'naturalised' species once established, are able to reproduce rapidly and eventually out-compete indigenous vegetation, creating large, almost monospecific stands (Bromilow, 2010). Such infestations can lead to a loss of indigenous biodiversity and a contingent reduction in ecosystems functioning. Exotic invasive plants are consequently responsible for widespread habitat loss and degradation throughout South Africa and adversely affect both the environment and economy.

6.4.4.1 Legislative Framework

South African legislation concerning alien invasive species comprises the Conservation of Agricultural Resources Act (CARA) (No. 43 of 1983) as amended, and the National Environmental Management: Biodiversity Act (2004) (No. 10 of 2004). Both sets of regulations have been development to control

September 2015



the spread of alien invasive species. It is incumbent on all land owners to assess their properties for listed species and take the necessary measures to comply with the legislation.

National Environmental Management: Biodiversity Act (Act No. 10 of 2004)

The NEMBA regulations categorise species into one of four categories; 1a, 1b, 2 and 3:

NEMBA Category 1a and 1b

Category 1a listed species are considered emerging invasive species. These species require immediate control by all landowners. Category 1b species on the other hand are established invasive species. The need regarding these species is to ensure that coherent control programme are implemented and that existing control programmes are maintained (Invasive Species South Africa, 2012, online).

NEMBA Category 2

Category 2 listed species are those that have economic or aesthetic value, yet which can become invasive and have negative ecological consequences. Provision has thus been made to control these species, yet provide mechanisms to continue derive benefit from them (Invasive Species South Africa, 2012, online).

NEMBA Category 3

Category 3 species are those that have the potential to become invasive and must be managed and contained accordingly (Invasive Species South Africa, 2012, online).

Conservation of Agricultural Resources Act (Act No. 43 of 1983)

The 2001 revision of the CARA recognises three categories of invasive plant, namely: Category 1 - declared weeds, Category 2 - declared invader plants with a commercial or utility value, and Category 3 - ornamental plants. These are listed in Regulations 15 and 16 of CARA. The regulations pertaining to each category are summarised below:

CARA Category 1: Declared weeds

Category 1 listed plants have no economic value and possess characteristics harmful to humans, animals or the environment. These species tend to produce high volumes of seed, are wind or bird dispersed, or have efficient vegetative reproduction, and are thus highly invasive causing substantial environmental degradation. As such, Category 1 listed plants may not be planted or propagated in rural and urban areas, and the trade in their seeds, cuttings and other propagatory material is prohibited. Moreover, it is recommended that active measures be taken to control and eradicate populations of these species (ARC, 2010, internet).

CARA Category 2: Declared invader plants with commercial or utility value

Although Category 2 listed plants are invasive species, they do have beneficial properties and general utility. They are permitted in demarcated areas (as granted by the Executive Officer) under controlled conditions, and in bio control reserves. Seed and propagative material may only be sold to, and acquired by land users of areas demarcated for that particular species, as determined by the Executive Officer. These species may not occur within 30 m of the 1:50 year flood line of a water course or wetland, except under authorisation in terms of the National Water Act (No. 36 of 1998) (ARC, 2010, internet).

CARA Category 3: Mostly ornamental plants

These are alien plants that are generally popular ornamental and garden species but show high invasive potential and frequently encroach into natural areas. Existing plants may remain provided they do not occur within 30 m from the 1:50 year flood line of a water course or wetland, and provided all reasonable steps are taken to limit the further spread of that species. No further planting or trade in propagative material is permitted (ARC, 2010, internet).

September 2015





6.4.4.2 Listed alien species recorded in the study area

Several listed alien invasive plants were recorded during the field survey. Although scattered alien plants were occasionally noted in natural, undisturbed areas, most were recorded in close proximity to habitation or at sites of noticeable anthropogenic disturbance. An inventory of alien invasive plants listed under CARA and/or NEMBA that were recorded in the study area is provides in Table 4.

Table 4: CARA and/or NEMBA listed alien invasive species recorded in the study area

Scientific name	Common name	NEMBA Category	CARA Category
Cirsium vulgare	Scotch Thistle	1b	1
Datura ferox	Large Thorn Apple	1b	1
Eucalyptus spp.	Gum tree	-	2
Melia azedarach	Syringa	1b or 3	3
Opuntia ficus-indica	Sweet Prickly Pear	1b	1
Prosopis glandulosa	Honey Mesquite	3	2
Schinus molle	Pepper Tree	-	X3
Echinopsis spachiana	Torch cactus	1b	1

6.5 Fauna Assessment

6.5.1 Mammals

The presence of twenty one mammal species was noted during the field survey, and considering the extent of natural habitat across the entire the study area and surrounding landscape, it is expected that the region has a rich and almost intact mammal assemblage.

Species recorded during the field survey include Steenbok (*Raphicerus campestris*) (Figure 22), Kudu (*Tragelaphus strepsiceros*), Aardvark (*Orycteropus afer*) (Figure 21), Yellow Mongoose (*Cynictis penicillata*), Striped polecat (*Ictonyx striatus*), Black-backed Jackal (*Canis mesomelas*), Porcupine (*Hystrix africaeaustralis*), Springhare (*Pedetes capensis*), Ground Squirrel (*Xerus inauris*), Hare species,(*Lepus* sp.), Chacma baboon (*Papio cynocephalus ursinus*), Sengi species (*Elephantus* sp.).

Anecdotal evidence from local land-users also indicates the presence of predators such as Leopard (*Panthrea pardus*), Caracal (*Caracal caracal*), Brown Hyaena (*Parahyaena brunnea*), Aardwolf (*Proteles cristatus*) and various ungulates, such as Warthog (*Phacochoerus africanus*), Common Duiker (*Sylvicapra grimmia*) (Figure 22), Springbok (*Antidorcas marsupialis*), Red Hartebeest (*Alcelaphus buselaphus*) and Gemsbok (*Oryx gazelle*). Unlike the Kudu, it was noted that Springbok, Red Hartebeest & Gemsbok are generally part of actively managed populations and are not freerange.

An additional 40 mammal species potentially occur in the region, as per the distribution maps presented in Stuart & Stuart (2007) – refer to APPENDIX B. Of these, fourteen are listed under NEMBA or the IUCN regional Red List as of conservation importance, while several additional species are further listed as either protected or specially protected under the Northern Cape Conservation Act (Act No. 9 of 2009) (see APPENDIX B for the status of those listed at a provincial level).

September 2015







Figure 22: Small antelope pellets, either Steenbok (Raphicerus campestris) or Common Duiker (Sylvicapra grimmia) recorded in study area

Figure 21: Aardvark (Orycteropus afer) burrow recorded in study area

Table 5: Red List and protected mammals occurring or potentially occurring in the study area

Scientific Name	Common Name	IUCN – Regional Status	NEMBA TOPS List (2013)	Probability of Occurrence
Atelerix frontalis	Southern African Hedgehog	Near Threatened	-	
Rhinolophus clivosus	Geoffroy's Horseshoe bat	Near Threatened	-	
Miniopterus schreibersii	Schreibers long-fingered Bat	Near Threatened	-	
Manis temminckii	Pangolin	Vulnerable	Vulnerable	
Vulpes chama	Cape Fox	-	Protected	
Tocyon megalotis	Bat-eared Fox	-	Protected	
Mellivora capensis	Honey Badger	Near Threatened	-	
Parahyaena brunnea	Brown Hyaena	-	Protected	Recorded
Felis nigripes	Small-spotted Cat	-	Protected	
Acinonyx jubatus	Cheetah	Vulnerable	Vulnerable	
Panthera pardus	Leopard	-	Protected	Recorded
Orycteropus afer	Aardvark	-	Protected	Recorded
Oryx gazella	Gemsbok	-	Protected	Recorded
Oreotragus oreotragus	Klipspringer	-	Protected	

6.5.2 Birds

The SABAP2 lists 244 birds for the general region in which the study area is located (see APPENDIX C), while 500 birds species have been recorded for the entire Northern Cape Province (AndersonAfrica, 2008). Listed birds are typical arid bushveld species and most are common throughout their natural range.

Birds recorded during passive, opportunistic encounters while traversing the study area include *inter alia*, African Red-eyed Bulbul (*Pycnonotus nigricans*), African Grey Hornbill (*Tockus nasutus*), Swallow-tailed Bee-eater (*Merops hirundineus*), European Bee-eater (*Merops apiaster*), Lilac-breasted Roller (*Coracias caudatus*), Pearl-spotted Owlet (*Glaucidium perlatum*), Red-eyed Dove (*Streptopelia semitorquata*), Common Scimitarbill (*Rhinopomastus cyanomelas*), Pied Crow (*Corvus albus*), Helmeted guineafowl (*Numida meleagris*), Redcrested Korhaan (*Eupodotis ruficrista*), Blacksmith Plover (*Vanellus armatus*), Fork-tailed Drongo (*Dicrurus adsimilis*), Crimson-breasted

September 2015





Shrike (Laniarius atrococcineus), Hadeda Ibis (Bostrychia hagedash), Jackal Buzzard (Buteo rufofuscus), Namaqua Sandgrouse (Pterocles namaqua), White-backed Mousebird (Colius colius), Kalahari Robin (Erythropygia paena), Melba finch (Pytilia melba), Whitebrowed Sparrow-weaver (Plocepasser mahali), Sociable Weaver (Philetairus socius), and Shaft-tailed Whydah (Vidua regia).

Raptors are of particular importance in the Northern Cape, with 51 species listed for the region (Anderson, 2000). Thirty five of these are resident species and 21 are considered common (Anderson, 2000). Raptors populations in the province are decreasing as a result of habitat loss, a reduction in food supply, and direct and indirect persecution. A notable concern *viz.* the proposed project, is that a number of raptors use electricity pylons for nesting, and are frequently killed by phase-to-phase or phase-to-earth electrocutions (Anderson, 2000).

Based on the relevant SABAP2 lists, 16 bird species of conservation importance potentially occur in the study area. These are listed in Table 6.

BirdLife SA's Wind Farm Sensitivity Map identifies sites and bird species sensitive to wind farm developments. Although these guidelines specifically concern wind farm developments, they do have applicability to other types of power generation projects and associated infrastructure, such as power lines. The BirdLife sensitivity map in relation to the study area is shown in Figure 23.

Table 6: Red List and protected birds potentially occurring in the study area

Scientific Name	Common Name	IUCN – Regional Status	NEMBA TOPS List (2013)	Northern Cape – Protected Species (2009)
Aquila rapax	Tawny Eagle	Endangered	-	Specially Protected
Aquila verreauxii	Verreaux's Eagle	Vulnerable	-	Specially Protected
Ardeotis kori	Kori Bustard	Near Threatened	Protected	Protected
Ciconia abdimii	Abdim's Stork	Near Threatened	-	Protected
Ciconia nigra	Black Stork	Vulnerable	-	Specially Protected
Cursorius rufus	Burchell's Courser	Vulnerable	-	Protected
Falco biarmicus	Lanner Falcon	Vulnerable	-	Specially Protected
Gyps africanus	White-backed Vulture	Endangered	Protected	Protected
Neotis ludwigii	Ludwig's Bustard	Endangered	Endangered	Specially Protected
Oxyura maccoa	Maccoa Duck	Near Threatened	-	Protected
Phoenicopterus minor	Lesser Flamingo	Near Threatened	-	Specially Protected
Phoenicopterus ruber	Greater Flamingo	Near Threatened	-	Protected
Polemaetus bellicosus	Martial Eagle	Endangered	Vulnerable	Specially Protected
Rhinoptilus africanus	Double-banded Courser	Near Threatened	-	Protected
Sagittarius serpentarius	Secretarybird	Vulnerable	-	Specially Protected
Threskiornis aethiopicus	African Sacred Ibis	-	Protected	Protected

Source: SABAP2

September 2015



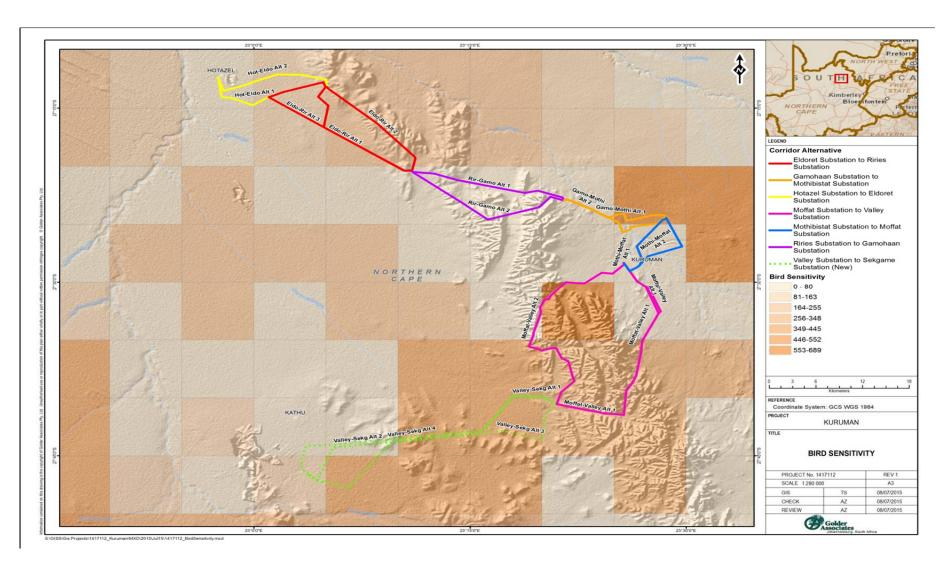


Figure 23: Power line alternatives in relation to BirdLife South Africa's Bird Sensitivity Map



6.5.3 Herpetofauna

A combination of summer rainfall, coupled with warm temperatures and high humidity promote a high degree of reptile and amphibian diversity in southern Africa's savannas (Carruthers, 2001, Alexander & Marais 2010). This is less so in the far Northern Cape which is characterised by arid savannas, with little standing water.

The distribution maps presented in Bates, et al. (2014) and indicate that 58 reptile species have been previously recorded in the region, while Minter et al. (2004) and Du Preez & Carruthers (2009) indicate the about 14 amphibians are potentially present. Of these, only two reptiles and one amphibian are of national conservation importance. These are the Horned Adder (Bitis caudalis) and Southern African Python (Python natalensis), both of which are listed as Protected under NEMBA (2013), and the Giant Bullfrog (Pyxicephalus adspersus) which has a regional IUCN Red List status of Near Threatened. A number of other species of both reptiles and amphibian are listed as either protected or specially protected according to the Northern Cape Conservation Act (Act No. 9 of 2009) (Table 7).

Horned Adder's favour dry sandy habitats and are widespread throughout the arid western regions of South Africa (Alexander & Marais, 2010). Southern African Pythons occur in savanna and forest habitats and are mostly found in eastern and north-eastern parts of South Africa. There are however records of Pythons in the north-eastern part of the Northern Cape (Bates, et al., 2014). The Giant bullfrog remains buried for much of the year in grassland and savanna areas, emerging after rain to breed in shallow, temporary streams and pans (Carruthers 2001). It is therefore possible that this species is present in the study area. These species are all threatened due to habitat transformation and fragmentation.

Refer to APPENDIX D and Table 8 for a list of all reptile and amphibians potentially occurring in the study area, respectively.

Table 7: Red List and protected reptiles potentially occurring in the study area

Scientific Name	Common Name	IUCN – Regional Status	NEMBA TOPS List (2013)	Northern Cape – Protected Species (2009)
Bitis caudalis	Horned Adder	-	Protected	-
Chamaeleo namaquensis	Namaqua Chameleon	-	-	Specially Protected
Dasypeltis scabra	Rhombic Egg-eater	-	-	Protected
Heliobolus lugubris	Bushveld Lizard	-	-	Protected
Lycophidion capense capense	Cape Wolf Snake	-	-	Protected
Meroles squamulosus	Savanna Lizard	-	-	Protected
Meroles suborbitalis	Spotted Desert Lizard	-	-	Protected
Nucras intertexta	Spotted Sandveld Lizard	-	-	Protected
Pedioplanis namaquensis	Namaqua Sand Lizard	-	-	Protected
Pelomedusa subrufa	Marsh Terrapin	-	-	-
Philothamnus semivariegatus	Spotted Bush Snake	-	-	Protected
Prosymna sundervallii	Sundevall's Shovel-Snout	-	-	Protected
Psammobates oculifer	Serrated Tent Tortoise	-	-	Protected
Pseudaspis cana	Mole Snake	-	-	Protected
Python natalensis	Southern African Python	-	Protected	Specially Protected
Stigmochelys pardalis	Leopard Tortoise	-	-	Protected
Varanus albigularis albigularis	Southern Rock Monitor	-	-	Protected
Source: Bates et al. (2014)				

September 2015





Table 8: Amphibians potentially occurring in the study area

Scientific Name	Common Name	IUCN – Regional Status	NEMBA TOPS List (2013)	Northern Cape – Protected Species (2009)	
Amieta angolensis	Common River Frog	-	-	Protected	
Amieta fuscigula	Cape River Frog	-	-	Protected	
Amietophrynus garmani	Eastern Olive Toad	-	-	Protected	
Amietophrynus gutturalis	Guttural Toad	-	-	Protected	
Amietophrynus poweri	Western Olive Toad	-	-	Protected	
Breviceps adspersus	Bushveld Rain Frog	-	-	Protected	
Cacosternum boettgeri	Boettger's Caco	-	-	Protected	
Kassina senegalensis	Bubbling Kassina	-	-	Protected	
Pyxicephalus adspersus	Giant Bullfrog	Near Threatened	-	Specially Protected	
Schismaderma carens	Red Toad	-	-	Protected	
Tomopterna cryptotis	Tremolo Sand Frog	-	-	Protected	
Tomopterna tandyi	Tandy's Sand Frog	-	-	Protected	
Vandijkophrynus gariepensis	Karoo Toad	-	-	Protected	
Xenopus laevis	Common Platanna	-	-	Protected	
Source: Minter et al. (2004), Du Preez & Carruthers (2009)					



Figure 24: Puff Adder (Bitis arientans) recorded in study area in close proximity to the Moffat Substation to Valley Substation power line route alternatives



Figure 25: A dead Rock Monitor (Varanus albigularis) noted along the R31 in study area

September 2015 Report No. 1417112-13485-1





7.0 IMPACT ASSESSMENT

7.1 Impact Assessment Methodology

The impacts will be ranked according to the methodology described below. Where possible, mitigation measures will be provided to manage impacts. In order to ensure uniformity, a standard impact assessment methodology will be utilised so that a wide range of impacts can be compared with each other. The impact assessment methodology makes provision for the assessment of impacts against the following criteria, as discussed below:

7.1.1 Extent of the impact

Extent intends to assess the footprint of the impact. The larger the footprint, the higher the impact rating will be. The table below provides the descriptors and criteria for assessment.

Table 9: Criteria for the assessment of the extent of the impact

Extent Descriptor	Definition	Rating
		4
Site	Impact footprint remains within the boundary of the site.	1
Local	Impact footprint extends beyond the boundary of the site to the adjacent surrounding areas.	2
Regional	Impact footprint includes the greater surrounds and may include an entire municipal or provincial jurisdiction.	3
National	The scale of the impact is applicable to the Republic of South Africa.	4
Global	The impact has global implications	5

7.1.2 Duration of the impact

The duration of the impact is the period of time that the impact will manifest on the receiving environment. Importantly, the concept of <u>reversibility</u> is reflected in the duration rating. The longer the impact endures, the less likely it is to be reversible. See Table 10 for the criteria for rating duration of impacts.

Table 10: Criteria for the rating of the duration of an impact

Duration Descriptor	Definition	Rating
Construction / Decommissioning phase only	The impact endures for only as long as the construction or the decommissioning period of the project activity. This implies that the impact is fully reversible.	1
Short term	The impact continues to manifest for a period of between 3 and 5 years beyond construction or decommissioning. The impact is still reversible.	2
Medium term	The impact continues between 6 and 15 years beyond the construction or decommissioning phase. The impact is still reversible with relevant and applicable mitigation and management actions.	3
Long term	The impact continues for a period in excess of 15 years beyond construction or decommissioning. The impact is only reversible with considerable effort in implementation of rigorous mitigation actions.	4
Permanent	The impact will continue indefinitely and is not reversible.	5

September 2015



7.1.3 Potential intensity of the impact

The concept of the potential intensity of an impact is the acknowledgement at the outset of the project of the potential significance of the impact on the receiving environment. For example, SO_2 emissions have the potential to result in significant adverse human health effects, and this potential intensity must be accommodated within the significance rating. The importance of the potential intensity must be emphasised within the rating methodology to indicate that, for an adverse impact to human health, even a limited extent and duration will still yield a significant impact.

Within potential intensity, the concept of <u>irreplaceable loss</u> is taken into account. Irreplaceable loss may relate to losses of entire faunal or floral species at an extent greater than regional, or the permanent loss of significant environmental resources. Potential intensity provides a measure for comparing significance across different specialist assessments. This is possible by aligning specialist ratings with the potential intensity rating provided here. This allows for better integration of specialist studies into the environmental impact assessment. See Table 11 and Table 12 below:

Table 11: Criteria for impact rating of potential intensity of a negative impact

Potential Intensity Descriptor	Definition of negative impact	Rating
High	Significant impact to human health linked to mortality/loss of a species/endemic habitat.	16
Moderate-High	Significant impact to faunal or floral populations/loss of livelihoods/individual economic loss.	8
Moderate	Reduction in environmental quality/loss of habitat/loss of heritage/loss of welfare amenity	4
Moderate-Low	Nuisance impact	2
Low	Negative change with no associated consequences.	1

Table 12: Criteria for the impact rating of potential intensity of a positive impact

Potential Intensity Descriptor	Definition of positive impact	Rating
Moderate-High	Net improvement in human welfare	8
Moderate	Improved environmental quality/improved individual livelihoods.	4
Moderate-Low	Economic development	2
Low	Positive change with no other consequences.	1

It must be noted that there is no HIGH rating for positive impacts under potential intensity, as it must be understood that no positive spinoff of an activity can possibly raise a similar significance rating to a negative impact that affects human health or causes the irreplaceable loss of a species.

7.1.4 Likelihood of the impact

This is the likelihood of the impact potential intensity manifesting. This is <u>not</u> the likelihood of the <u>activity</u> occurring. If an impact is unlikely to manifest then the likelihood rating will reduce the overall significance. Table 13 provides the rating methodology for likelihood.

The rating for likelihood is provided in fractions in order to provide an indication of percentage probability, although it is noted that mathematical connotation cannot be implied to numbers utilised for ratings.

September 2015





Table 13: Criteria for the rating of the likelihood of the impact occurring

Likelihood Descriptor	Definition	Rating
Improbable	The possibility of the impact occurring is negligible and only under exceptional circumstances.	0.1
Unlikely	The possibility of the impact occurring is low with a less than 10% chance of occurring. The impact has not occurred before.	0.2
Probable	The impact has a 10% to 40% chance of occurring. Only likely to happen once in every 3 years or more.	0.5
Highly Probable	It is most likely that the impact will occur and there is a 41% to 75% chance of occurrence.	0.75
Definite	More than a 75% chance of occurrence. The impact will occur regularly.	1

7.1.5 Cumulative Impacts

Cumulative impact are reflected in the in the <u>potential intensity</u> of the rating system. In order to assess any impact on the environment, cumulative impacts must be considered in order to determine an accurate significance. Impacts cannot be assessed in isolation. An integrated approach requires that cumulative impacts be included in the assessment of individual impacts.

The nature of the impact should be described in such a way as to detail the potential cumulative impact of the activity.

7.1.6 Significance Assessment

The significance assessment assigns numbers to rate impacts in order to provide a more quantitative description of impacts for purposes of decision making. Significance is an expression of the risk of damage to the environment, should the proposed activity be authorised.

To allow for impacts to be described in a quantitative manner in addition to the qualitative description given above, a rating scale of between 1 and 5 was used for each of the assessment criteria. Thus the total value of the impact is described as the function of significance, which takes cognisance of extent, duration, potential intensity and likelihood.

Impact Significance = (extent + duration + potential intensity) x likelihood

Table 14 provides the resulting significance rating of the impact as defined by the equation as above.

Table 14: Significance rating formulas

Score	Rating	Implications for Decision-making					
< 3	Low	Project can be authorised with low risk of environmental degradation					
3 - 9	Moderate	Project can be authorised but with conditions and routine inspections. Mitigation measures must be implemented.					
10 - 20	High	Project can be authorised but with strict conditions and high levels of compliance and enforcement. Monitoring and mitigation are essential.					
21 - 26	Fatally Flawed	Project cannot be authorised					

32

September 2015

Report No. 1417112-13485-1



7.2 Impact Identification

- The primary project related concern is the **disturbance and fragmentation of natural habitat** that will result from woody vegetation clearing to allow for power line construction and operation.
- Other secondary concerns that may arise from the proposed project include
 - Killing or injuring of fauna in the study area; and
 - Increased harvesting of flora products;

These primary and secondary concerns are characterised in Section 7.3 and rated for environmental risk in Table 15.

7.3 Impact Characterisation

7.3.1 Primary Impact - Disturbance and fragmentation of natural habitat

- All vegetation at proposed substation sites and where pylons will be erected will also be cleared to facilitate construction;
- Woody vegetation may need to be cleared during construction to provide vehicle access to portions of the existing power line servitudes for decommissioning activities and proposed power line servitudes for construction activities;
- During the operational phase woody vegetation under the new power lines will also need to be cleared to mitigate arcing risks;

Vegetation clearing may cause habitat disturbance and fragmentation as follows:

- In natural, undisturbed areas vegetation clearing will result in habitat loss, disturbance (alteration), and fragmentation. These impacts will be an ecological impact of concern; and
- In areas already disturbed by anthropogenic activities, such as around towns/settlements and immediately adjacent to major roads or existing power line servitudes, the resulting habitat loss, disturbance and fragmentation will not be ecological impact of major concern;
- It is likely that plant species of conservation importance, such as *Acacia erioloba, Boscia albitrunca* and *Acacia haematoxylon* that occur within the proposed power line servitude will need to be cleared to prevent arcing.

7.3.2 Secondary Impacts

Killing or injuring of fauna

Savanna areas in South Africa provide habitat for a rich assemblage of fauna. In natural areas fauna species can be killed or injured during the construction and operational phases of development projects. Common causes of death and injury include:

- Electrocution and collision of birds on power lines Anderson (2000) highlights the electrocution and collision of raptors and large Bustards and Cranes on power lines as being a major form of direct impact on birds in the Northern Cape. Smaller capacity power lines, such as those proposed to be developed, (11kV to 132 kV) have been reported to be particularly lethal for raptor electrocutions (Endangered Wildlife Trust);
- Direct death/injury during woody vegetation clearing and earth works particularly reptiles and nesting birds (e.g. Sociable Weaver *Philetairus socius* – see Figure 26); and
- Hunting and snaring by construction workers.







Figure 26: Sociable Weaver (Philetairus socius) nest recorded during the field screening. These are sensitive features and should be avoided during vegetation clearing

Increased natural resource utilisation

Construction activities in undeveloped natural areas can provide access to previously inaccessible sites. This in turn can result in increased levels of natural resource utilisation by construction workers and local inhabitants. Commonly, this can take the form of poaching, wood collecting and medicinal plant harvesting.

Of particular concern *viz*. the proposed project is the potential increase in harvesting / collecting of *Acacia erioloba* wood products. The wood of *Acacia erioloba* is hard and heavy and makes exceptional firewood and is readily harvested throughout its range (Smit 1999, Seymour & Milton 2003).





Table 15: Assessment scoring of ecological impacts identified for the construction phase

CON	ISTRU	JCTIOI	N PHA	SE

Activity	Nature of Impact	Impact type	Extent	Duration	Potential Intensity	Likelihood	Rating
	Direct Impact:	Existing					
	Loss, disturbance and fragmentation of natural habitat, caused by vegetation clearing	Cumulative	2	3	8	1	13 - HIGH
Vegetation clearing/disturbance during construction		Residual	2	3	4	1	9 - MOD
	_	Existing					
Earth works and vegetation clearing, hunting/snaring	Killing or injuring of fauna in the	Cumulative	2	1	4	0.75	5 - MOD
clearing, nunting/snaring	study area	Residual	1	1	2	0.5	2 - LOW
	<u>-</u>	Existing					
Wood collecting and medicinal plant harvesting	Increased harvesting of flora	Cumulative	2	1	8	0.5	6 - MOD
plant harvesting	products	Residual	2	1	4	0.2	1 - LOW





Table 16: Assessment scoring of ecological impacts identified for the operational phase

OPERATIONAL PHASE Potential Activity **Nature of Impact** Impact type Rating Extent Duration Likelihood Intensity **Direct Impact:** Existing Disturbance and fragmentation of Cumulative 2 8 13 - HIGH 3 1 natural habitat, caused by the continued clearing of woody vegetation in powerline servitude Woody vegetation maintenance Residual 2 3 9 - MOD 1 Existing Killing or injuring of fauna (specifically Cumulative 1 4 8 0.75 10 - HIGH Power line electrocutions raptors) in the study area Residual 1 4 4 0.5 5 - MOD





Table 17: Assessment scoring of ecological impacts identified for the decommissioning phase

DECOMMISSIONING PHASE Potential Activity **Nature of Impact** Likelihood Rating Impact type Extent Duration Intensity **Direct Impact:** Existing Disturbance of natural habitat, Cumulative 0.5 1 1 4 3 - MOD caused by decommissioning activities Vegetation clearing/disturbance Residual 1 0.5 2 - LOW Existing Killing or injuring of fauna 5 - MOD Cumulative 1 1 8 0.5 Hunting/snaring and habitat destruction (specifically nesting birds) occurring on/along power line Residual 1 - LOW 1 0.2 1 4 infrastructure



7.4 Comparative Corridor Evaluation

Habitat around towns and along roads is more disturbed than adjacent farmland areas, but apart from these and other relatively small-scale variations, the type of arid savanna across the entire study area is generally uniform and no specific sites of pronounced ecological sensitivity or importance were noted at the high-level at which this screening study was undertaken.

Flora species of conservation importance were noted throughout the study area, and it is likely that a number of these, particularly *Acacia erioloba* trees, may need to be cleared regardless of which route alternatives are ultimately selected.

To determine the 'preferred' routes from an ecological perspective, a desktop evaluation of the alternatives using the course-grain criteria described below was undertaken:

- Length of proposed routes in relation to existing linear disturbances/ infrastructure Corridors that are closely aligned to existing linear disturbances/ infrastructure, such as roads and large power lines, will cause less habitat disturbance and fragmentation as the disturbance footprint can be aligned to overlap. Routes overlap closely aligned to existing linear infrastructure are also easier to access.
- Proposed routes in relation to BirdLife South Africa's Sensitivity Map The BirdLife sensitivity map in relation to the study area is shown in Figure 23.

A two point scoring system was used, with 2 points been awarded for a route option that is more closely aligned to existing linear infrastructure than its alternatives, which receives 1 point. Similarly, if a proposed route bisects a pentad that contains a higher bird sensitivity score than its alternative, it receives a score of 1 and the other alternative a score of 2. In the event that there is no difference in between route alternatives of a particular criterion, then both alternatives are assigned a score of 1. A scoring matrix is provided in Table 18 and a scoring rationale provided below.

Hot-Eldo Alt 1 and Hot-Eldo Alt 2

Both routes traverse through areas with the same bird sensitivity scores, with a highest score of 134. Hot-Eldo Alt 2 is just under a kilometre shorter than Hot-Eldo Alt 1 (13.7 km and 14.6 km, respectively) and traverses along or in close proximity to existing linear infrastructure for a greater distance (approx. 8.9 km). Accordingly, **Hot-Eldo Alt 2** is the preferred option for the power line between the Hotazel Substation and the Eldoret Substation.

Eldo-Rir Alt 1, Eldo-Rir Alt 2 and Eldo-Rir Alt 3

The Eldo-Rir routes all traverse through areas with the same bird sensitivity scores, with a highest score of 208. Eldo-Rir Alt 2 is located in the hilly, natural vegetation to the north of the R31 arterial road and is therefore not a preferred option. Eldo-Rir Alt 1 and Eldo-Rir Alt 3 are both aligned to the R31 arterial road – a major linear disturbance - for much of their length. Ecologically these routes are very similar and achieve the same evaluation score. However, **Eldo-Rir Alt 1** is shorter than Eldo-Rir Alt 3 and is therefore the preferred option.

Rir-Gamo Alt 1 and Rir-Gamo Alt 2

Both routes traverse through areas with the same bird sensitivity scores, with a highest score of 208. Rir-Gamo Alt 1 is shorter (16 km) than Rir-Gamo Alt 2 (21 km) and is closely aligned to R31 arterial road for most of its length. Rir-Gamo Alt 2 on the other hand traverses through the natural mountainous habitat to the south of the R31. **Rir-Gamo Alt 1** is the preferred option for the power line between Gamohaan Substation and the proposed Mothibistat Substation.

Gamo-Mothi Alt 1 and Gamo-Mothi Alt 2

These proposed routes are very similar, and are both closely aligned to R31 arterial road for much of their length. Both routes also traverse through pentads containing the same bird sensitivity scores, with a bird highest score of 622. Gamo-Mothi Alt 2 however, traverses through the 622 scoring pentad for longer than stretch then Gamo-Mothi Alt 1. **Gamo-Mothi Alt 1** is thus the preferred option.





Mothi-Moffat Alt 1 and Mothi-Moffat Alt 2

Mothi-Moffat Alt 1 is 11 km long and Mothi-Moffat Alt 2 is 13 km long. Both are centred in the disturbed footprint of Kuruman town and surrounding residential areas. Mothi-Moffat Alt 1 however, is more direct and closely aligned with an existing road. These routes also traverse through areas with the same bird sensitivity scores. **Mothi-Moffat Alt 1** is the preferred option.

Moffat -Valley Alt 1 and Moffat -Valley Alt 2

Moffat –Valley Alt 1 is aligned to both the R31 arterial road and a smaller gravel district road for much of its proposed length. Moffat –Valley Alt 2 on the other hand, traverses through areas of relatively undisturbed mountainous and savanna habitat. Moffat –Valley Alt 2 also traverses through a pentad with a higher bird sensitivity score (622) than the Moffat –Valley Alt 1. Accordingly, **Moffat –Valley Alt 1** is the preferred option.

Valley-Sekg Alt 1, Valley-Sekg Alt 2, Valley-Sekg Alt 3 and Valley-Sekg Alt 4

The proposed route alternatives for this section are very similar. They are all traverse through the same pentads and thus have the same bird sensitivity. Valley-Sekg Alt 4 is more direct and aligned to existing disturbance corridors in the form of farm roads. **Valley-Sekg Alt 4** is thus the preferred option.





Table 18: Corridor Evaluation

	Hot-Eldo Alt 1	Hot-Eldo Alt 2	Eldo-Rir Alt 1	Eldo-Rir Alt 2	Eldo-Rir Alt 3	Rir-Gamo Alt 1	Rir-Gamo Alt 2	Gamo-Mothi Alt 1	Gamo-Mothi Alt 2	Mothi-Moffat Alt 1	Mothi-Moffat Alt 2	Moffat-Valley Alt 1	Moffat-Valley Alt 2	Valley-Sekg Alt 1	Valley-Sekg Alt 2	Valley-Sekg Alt 3	Valley-Sekg Alt 4
Length of proposed route in relation to existing linear disturbances/infrastructure	1	2	2	1	2	2	1	1	1	2	1	2	1	1	1	2	2
Corridor alignments in relation to BirdLife South Africa's Sensitivity Map	1	1	1	1	1	1	1	2	1	1	1	2	1	1	1	1	1
	2	3	3	2	3	3	2	3	2	3	2	4	2	2	2	3	3
Total	ı	Preferred	Preferred	-		Preferred	-	Preferred	-	Preferred	-	Preferred	-		-	-	Preferred



7.5 Proposed Mitigation Measures

Table 19 provides a list of potential mitigation and monitoring measures recommended for inclusion into the environmental management programme. Mitigation measures were based on *inter alia*:

- Standard best practises for development projects in natural areas;
- Specific recommendations concerning the management of potential birds impacts from BirdLife South Africa² and Anderson (2000)

Table 19: Impacts and recommended mitigation measures

Impact	Proposed mitigation measure
	The clearing of vegetation at proposed substation sites and at pylon footprints should be keep to a minimum necessary for construction. No unnecessary clearing should be permitted outside of these areas.
	Where proposed power line corridors lie adjacent to existing linear infrastructure/disturbances (e.g. power lines and roads) these new corridors should be as closely aligned to the existing corridors.
	The width of the power line corridors where woody vegetation is actively maintained during the operational phase must be kept to an absolute minimum that permits safe operation of the power line.
Disturbance and fragmentation of natural habitat	 The powerline servitudes within each of the preferred corridors should be aligned to avoid sensitive ecological features. A walkdown of each preferred power line corridor, prior to servitude finalisation, thus needs to be undertaken by an ecological specialist to identify sensitive ecological features and to guide the alignment the actual power line servitude to avoid these features. Sensitive ecological features may <i>inter alia</i> include: Large protected tree specimens;
парна	 Prominent protected tree patches, specifically Acacia erioloba woodland patches;
	Raptor nests and large Sociable Weaver nests;
	If clearing of plant species of conservation importance is unavoidable, a removal permit from the relevant authority must be obtained. For species listed under the provinces ordinances, the relevant authority is the Northern Cape Department of Environment and Nature Conservation. For protected trees, the National Department of Agriculture, Forestry and Fisheries is the relevant authority. For regional Red List species and those listed under NEMBA the National Department of Environmental Affairs is the relevant authority.
	An ECO needs to be appointed during construction to oversee the recommendations provided by the ecological specialist following the corridor walkdown regarding, inter alia, power line alignment in relation to sensitive features and obtaining removal/relocation permits.
	 An ECO or trained individual should be available during the construction phase to manage any wildlife-human interactions.
Killing or injuring of fauna in	A low speed limit should be enforced on site to reduce wildlife-collisions.
the study area	 Employees and contractors should be made aware of the presence of, and rules regarding fauna and the prohibition of hunting through suitable induction training.
	 No clearing of large Sociable Weaver nests or raptor nests should be

 $^{^{2}}$ Position statement on the effect of solar power facilities on birds.





Impact	Pro	Proposed mitigation measure				
		permitted. New power lines should be aligned to avoid the clearing of trees containing Sociable Weaver and raptor nests.				
	ŀ	Power lines should be designed to be 'raptor friendly' Devices/designs that could be considered include staggered insulators, raptor-protectors and/or perch deterrents. The Endangered Wildife Trust's (EWT) Birds of Prey Programme should be consulted in this regard.				
	•	Periodic monitoring along operational power lines should be undertaken by an ornithologist to ensure that raptor friendly devices installed on power lines are effectives.				
Increased harvesting flora products	f	Employees and contractors should be prevented from harvesting natural products.				
	-	Alternative wood fuel should be supplied to employees and contractors to prevent the collecting of <i>Acacia erioloba</i> wood for fuel.				

8.0 CONCLUSIONS AND RECOMMENDATIONS

The majority of the study area comprises natural, relatively undisturbed vegetation that provides habitat for a potentially rich assemblage of fauna and flora. It is therefore important that efforts are made during all phases of the proposed project to mitigate negative impacts on flora and fauna communities.

Wherever possible, it is recommended that power line servitudes be closely aligned to existing linear disturbances, such as roads and existing powerlines. This will limit additional habitat fragmentation and disturbance.

It is further recommended that upon confirmation of the preferred power line alternatives, a specialist ecologist conduct a corridor walk-down along the entire length of each route to identify particular sites of ecological sensitivity (specifically mature clusters of protected tress) and to guide the actual power line servitude alignment to avoid these sensitivity features.

9.0 REFERENCE

Please note reference books, field guides, journal articles and guidelines not necessarily cited in the text, but used in the field work and in the compilation of this report, have also been included as references.

Agricultural Research Council, 2010. Legal obligations regarding invasive alien plants in South Africa. [Online] Available at: http://www.arc.agric.za/home.asp?pid=1031. [Accessed December 2011].

Alexander, G. & Marais, J., 2010. A guide to the reptiles of Southern Africa. Cape Town: Struik Nature. AndersonAfrica, 2008. AndersonAfrica. [Online]. Available at: http://www.andersonafrica.co.za.[Accessed April 2015].

Anderson, M., 2000. Raptor Conservation in the Northern Cape Province, South Africa. Ostrich: Journal of African Ornithology, Volume 71, pp. 25-32.

Animal Demographic Unit, 2011. The Southern Africa Bird Atlas Project 2. [Online] Available at: http://sabap2.adu.org.za/. [Accessed February 2015].

Animal Demographic Unit, 2014. Virtual Museum - MammalMAP, FrogMap, ReptileMap. [Online]. Available at: http://vmus.adu.org.za/?vm=MammalsMap. [Accessed February 2015].

Bates, M. et al., 2014. Atlas and Red List of the Reptiles of South Africa, Lesotho and Swaziland.. Pretoria: Suricata 1. South African National Biodiversity Institute.



Begon, M., Harper, J. L. & Townsend, C. R., 1996. Ecology: individuals, populations and communities. Oxford: Blackwell Science.

BirdLife South Africa, 2013. Avian Wind Farm Sensitivity Map. [Online]. Available at: www.birdlife.org.za /conservation/terrestrial-bird-conservation/birds-and-renewable-energy/wind-farm-map. [Accessed March 2015].

BirdLife South Africa, 2013. Important Bird Areas. [Online]. Available at: www.birdlife.org.za/conservation/iba/ibamap. [Accessed February 2015].

BirdLife South Africa, n.d. Position Statement on the effect of solar power facilities on birds. Available at: www.birdlife.org.za/

Branch, B., 1998. Field guide to snakes and other reptiles of Southern Africa. Cape Town: Struik Publishers.

Bromilow, C., 2010. Problem Plants and Alien Weeds of South Africa. Pretoria: Briza Publishers.

Carruthers, V., 2001. Frogs and Frogging in South Africa. Cape Town: Struik Publishers.

Coetzee, K., 2005. Caring for natural rangelands. Pietermarizburg: University of KwaZulu-Natal Press.

Conservation of Agricultural Resources Act, 1983. Act No. 43 of 1983. Cape Town: s.n.

Du Preez, L. & Carruthers, V., 2009. A complete guide to the frogs of Southern Africa. Cape Town: Struik Publishers.

Endangered Wildlife Trust, n.d. Raptor electrocutions on electricity pylon. Birds of Prey Programme: Information Flier.

Fahrig, L., 2003. Effects of habitat fragmentation on biodiversity. Annual Review of Ecological Evolutionary Systems, pp. 487-515.

Manning, J., 2009. Field guide to wild flowers of South Africa. Cape Town: Struik Nature.

Minter, L. R. et al., 2004. Atlas and Red Data book of the frogs of South Africa, Lesotho and Swaziland. Washington, DC: Smithsonian Institute.

Mucina, L. & Rutherford, M. C., 2006. Vegetation map of South Africa, Lesotho and Swazliland.. Pretoria: South African National Biodiversity Institute.

National Environmental Management Act, 1998. (Act No. 107 of 1998). Cape Town: s.n.

National Forests Act, 1998. (Act No. 84 of 1998) List of Protected Tree Species. s.l.:s.n.

NEMBA - Alien and invasive species lists, 2014. National Environmental Management: Biodiversity Act (No. 10 of 2004) - Alien and invasive species lists. No. 37886: Government Gazette, 1 August 2014.

NEMBA ToPS List, 2013. National Environmental Management: Biodiversity Act (No. 10 of 2004) - Lists of critically endangered, endangered, vulnerable and protected species. No. 36375: Government Gazette, 16 April 2013.

NEMBA, 2011. National Environmental Management: Biodiversity Act (No. 10 of 2004) National list of threatened terrestrial ecosystems for South Africa. No. 34809: s.n.

Palgrave, K. C., 2002. Trees of Southern Africa. Cape Town: Struik Publishers.

POSA, 2009. Plants of Southern Africa (SANBI). [Online]. Available at: ttp://posa.sanbi.org/searchspp.php. [Accessed January 2015].

Schmidt, E., Lotter, M. & McCleland, W., 2002. Trees and shrubs of Mpumalanga and Kruger National Park. Johannesburg: Jacana media.

Scholes, R. J. & Walker, B. H., 1993. An African savanna. Cambridge: Cambridge University Press.





Seymour, C. & Milton, A., 2003. A collation and overview of research information on Acacia erioloba (Camel thorn) and identification of relevant research gaps to inform protection of the species. DWAF Contract #2003-089: Department of Water Affairs and Forestry.

Sinclair, I., Hockey, P. & Tarboton, W., 1997. Birds of Southern Africa. Cape Town: Struik Publishers.

Smit, N., 1999. Guide to the Acacias of South Africa. Pretoria: Briza Publishers.

South African National Biodiversity Institute (SANBI), 2008. Species Status Database. [Online] Available at: http://www.speciesstatus.sanbi.org/reports/Conservation.aspx?SPID=195. [Accessed January 2015].

Stuart, C. & Stuart, T., 2007. Field Guide to Mammals of Southern Africa. Cape Town: Struik Publishers.

Tainton, N., 1999. Veld Management in South Africa. Pietermarizburg: University of Natal.

Van Oudtshoorn, F., 1999. Guide to grasses of Southern Africa. Pretoria: Briza Publishers.

Van Wyk, B. & Malan, S., 1998. Field guide to the wild flowers of the Highveld. Cape Town: Struik Publishers.

Van Wyk, B. & Smith, G., 2014. Guide to the Aloes of South Africa. Third ed. Pretoria: Briza Publishers.

Van Wyk, B. & Van Wyk, P., 1997. Field Guide to Trees of Southern Africa. Cape Town: Struik Publishers.

Ward, D., 2005. Do we understand the cause of bush encroachment in African savanna's? African Journal of Range and Forage Science, 22(2), pp. 101-105.

GOLDER ASSOCIATES AFRICA (PTY) LTD.

Andrew Zinn Terrestrial Ecologist

Dr Brent Baxter Senior Environmental Specialist

AZ/BB/az

Reg. No. 2002/007104/07

Directors: SA Eckstein, RGM Heath, SC Naidoo, GYW Ngoma

Golder, Golder Associates and the GA globe design are trademarks of Golder Associates Corporation.

g:\projects\1417112 - zitholele eskom terr eco study kuruman\6.1 deliverables\1417112-13485-1_kurumanpowerline_final.docx





APPENDIX A

Plant species recorded in the relevant QDS according to SANBI's POSA Database





Family	Species Name
ACANTHACEAE	Cheilanthes hirta Sw. var. brevipilosa W.& N.Jacobsen
ACANTHACEAE	Chironia palustris Burch. subsp. palustris
ACANTHACEAE	Chrysocoma ciliata L.
ACANTHACEAE	Chrysopogon serrulatus Trin.
ACANTHACEAE	Cineraria vallis-pacis Dinter ex Merxm.
ACANTHACEAE	Coccinia sessilifolia (Sond.) Cogn.
ACANTHACEAE	Coelachyrum yemenicum (Schweinf.) S.M.Phillips
ACANTHACEAE	Portulaca kermesina N.E.Br.
ACANTHACEAE	Prosopis glandulosa Torr. var. glandulosa
ACANTHACEAE	Prosopis velutina Wooton
ACANTHACEAE	Solanum lichtensteinii Willd.
ACANTHACEAE	Solanum supinum Dunal var. supinum
ACANTHACEAE	Tephrosia lupinifolia DC.
ACANTHACEAE	Tephrosia purpurea (L.) Pers. subsp. leptostachya (DC.) Brummitt var. leptostachya
AIZOACEAE	Pavonia burchellii (DC.) R.A.Dyer
AMARANTHACEAE	Amellus tridactylus DC. subsp. arenarius (S.Moore) Rommel
AMARANTHACEAE	Anacampseros filamentosa (Haw.) Sims subsp. filamentosa
AMARANTHACEAE	Anchusa riparia A.DC.
AMARANTHACEAE	Anthephora argentea Gooss.
AMARANTHACEAE	Anthephora pubescens Nees
AMARANTHACEAE	Pulicaria scabra (Thunb.) Druce
AMARANTHACEAE	Searsia lancea (L.f.) F.A.Barkley
AMARANTHACEAE	Searsia rigida (Mill.) F.A.Barkley var. rigida
AMARANTHACEAE	Searsia tridactyla (Burch.) Moffett
AMARANTHACEAE	Seddera capensis (E.Mey. ex Choisy) Hallier f.
AMARANTHACEAE	Seddera suffruticosa (Schinz) Hallier f.
AMARANTHACEAE	Selago mixta Hilliard
AMARANTHACEAE	Tragus racemosus (L.) All.
APIACEAE	Cleome conrathii Burtt Davy
APIACEAE	Heliotropium strigosum Willd.
APIACEAE	Hermannia comosa Burch. ex DC.
APOCYNACEAE	Crotalaria leubnitziana Schinz
APOCYNACEAE	Pteronia mucronata DC.
APOCYNACEAE	Ptycholobium biflorum (E.Mey.) Brummitt subsp. biflorum
ASPARAGACEAE	Brassica tournefortii Gouan
ASPARAGACEAE	Buddleja saligna Willd.
ASPARAGACEAE	Bulbine abyssinica A.Rich.





Family	Species Name
ASPARAGACEAE	Bulbostylis burchellii (Ficalho & Hiern) C.B.Clarke
ASPARAGACEAE	Bulbostylis hispidula (Vahl) R.W.Haines subsp. pyriformis (Lye) R.W.Haines
ASPHODELACEAE	Andropogon chinensis (Nees) Merr.
ASPHODELACEAE	Andropogon schirensis Hochst. ex A.Rich.
ASPHODELACEAE	Cucumis africanus L.f.
ASPHODELACEAE	Cucumis heptadactylus Naudin
ASPLENIACEAE	Cenchrus ciliaris L.
ASPLENIACEAE	Chaenostoma halimifolium Benth.
ASTERACEAE	Anthospermum rigidum Eckl. & Zeyh. subsp. pumilum (Sond.) Puff
ASTERACEAE	Chamaecrista biensis (Steyaert) Lock
ASTERACEAE	Cleome angustifolia Forssk. subsp. diandra (Burch.) Kers
ASTERACEAE	Cleome kalachariensis (Schinz) Gilg & Gilg-Ben.
ASTERACEAE	Diospyros lycioides Desf. subsp. lycioides
ASTERACEAE	Dipcadi viride (L.) Moench
ASTERACEAE	Hermannia modesta (Ehrenb.) Mast.
ASTERACEAE	Hermannia tomentosa (Turcz.) Schinz ex Engl.
ASTERACEAE	Hermbstaedtia fleckii (Schinz) Baker & C.B.Clarke
ASTERACEAE	Hermbstaedtia odorata (Burch.) T.Cooke var. odorata
ASTERACEAE	Heteropogon contortus (L.) Roem. & Schult.
ASTERACEAE	Hibiscus engleri K.Schum.
ASTERACEAE	Indigastrum argyraeum (Eckl. & Zeyh.) Schrire
ASTERACEAE	Indigofera alternans DC. var. alternans
ASTERACEAE	Melinis nerviglumis (Franch.) Zizka
ASTERACEAE	Melolobium candicans (E.Mey.) Eckl. & Zeyh.
ASTERACEAE	Ornithoglossum vulgare B.Nord.
ASTERACEAE	Oropetium capense Stapf
ASTERACEAE	Osteospermum leptolobum (Harv.) Norl.
ASTERACEAE	Osteospermum microphyllum DC.
ASTERACEAE	Osteospermum muricatum E.Mey. ex DC. subsp. muricatum
ASTERACEAE	Otoptera burchellii DC.
ASTERACEAE	Parkinsonia africana Sond.
ASTERACEAE	Pegolettia retrofracta (Thunb.) Kies
ASTERACEAE	Pelargonium myrrhifolium (L.) L'Hér. var. myrrhifolium
ASTERACEAE	Peliostomum leucorrhizum E.Mey. ex Benth.
ASTERACEAE	Pellaea calomelanos (Sw.) Link var. calomelanos
ASTERACEAE	Pentzia argentea Hutch.
ASTERACEAE	Pentzia calcarea Kies





Family	Species Name
ASTERACEAE	Pentzia quinquefida (Thunb.) Less.
ASTERACEAE	Pergularia daemia (Forssk.) Chiov. subsp. daemia
ASTERACEAE	Phyllanthus maderaspatensis L.
ASTERACEAE	Phyllanthus parvulus Sond. var. garipensis (E.Mey. ex Drège) RadclSm.
ASTERACEAE	Phyllanthus parvulus Sond. var. parvulus
ASTERACEAE	Piaranthus decipiens (N.E.Br.) Bruyns
ASTERACEAE	Plagiochasma rupestre (J.R.& G.Forst.) Steph. var. rupestre
ASTERACEAE	Plinthus karooicus I.Verd.
ASTERACEAE	Pseudognaphalium luteo-album (L.) Hilliard & B.L.Burtt
ASTERACEAE	Rhigozum obovatum Burch.
ASTERACEAE	Rhigozum trichotomum Burch.
ASTERACEAE	Rhynchosia confusa Burtt Davy
ASTERACEAE	Rhynchosia holosericea Schinz
ASTERACEAE	Rhynchosia totta (Thunb.) DC. var. totta
ASTERACEAE	Rhynchosia venulosa (Hiern) K.Schum.
ASTERACEAE	Riccia albolimbata S.W.Arnell
ASTERACEAE	Rosenia humilis (Less.) K.Bremer
ASTERACEAE	Salsola kali L.
ASTERACEAE	Salsola patentipilosa Botsch.
ASTERACEAE	Salsola rabieana I.Verd.
ASTERACEAE	Sida ovata Forssk.
ASTERACEAE	Solanum burchellii Dunal
ASTERACEAE	Tolpis capensis (L.) Sch.Bip.
ASTERACEAE	Trachyandra laxa (N.E.Br.) Oberm. var. laxa
ASTERACEAE	Vahlia capensis (L.f.) Thunb. subsp. vulgaris Bridson var. vulgaris
BORAGINACEAE	Aptosimum elongatum Engl.
BORAGINACEAE	Ipomoea suffruticosa Burch.
BORAGINACEAE	Sarcostemma viminale (L.) R.Br. subsp. viminale
BORAGINACEAE	Scabiosa columbaria L.
BORAGINACEAE	Schizachyrium sanguineum (Retz.) Alston
BORAGINACEAE	Schmidtia kalahariensis Stent
BRASSICACEAE	Crotalaria orientalis Burtt Davy ex I. Verd. subsp. orientalis
BRASSICACEAE	Melolobium exudans Harv.
BRASSICACEAE	Salvia stenophylla Burch. ex Benth.
BRYACEAE	Crotalaria spartioides DC.
BRYACEAE	Crotalaria sphaerocarpa Perr. ex DC. subsp. sphaerocarpa
BUDDLEJACEAE	Croton gratissimus Burch. var. gratissimus





Family	Species Name
CAPPARACEAE	Enneapogon cenchroides (Licht. ex Roem. & Schult.) C.E.Hubb.
CAPPARACEAE	Enneapogon desvauxii P.Beauv.
CAPPARACEAE	Enneapogon scoparius Stapf
CAPPARACEAE	Equisetum ramosissimum Desf. subsp. ramosissimum
CARYOPHYLLACEAE	Hermannia jacobeifolia (Turcz.) R.A.Dyer
CELASTRACEAE	Putterlickia saxatilis (Burch.) M.Jordaan
CELASTRACEAE	Raphionacme velutina Schltr.
CELASTRACEAE	Requienia sphaerosperma DC.
CHENOPODIACEAE	Chascanum adenostachyum (Schauer) Moldenke
CHENOPODIACEAE	Dimorphotheca cuneata (Thunb.) Less.
CHENOPODIACEAE	Dimorphotheca zeyheri Sond.
COMMELINACEAE	Eragrostis echinochloidea Stapf
COMMELINACEAE	Eragrostis nindensis Ficalho & Hiern
COMMELINACEAE	Eragrostis pallens Hack.
COMMELINACEAE	Eragrostis rigidior Pilg.
COMMELINACEAE	Eragrostis trichophora Coss. & Durieu
COMMELINACEAE	Eriocephalus glandulosus M.A.N.Müll.
CONVOLVULACEAE	Eriospermum corymbosum Baker
CONVOLVULACEAE	Erlangea misera (Oliv. & Hiern) S.Moore
CONVOLVULACEAE	Erucastrum strigosum (Thunb.) O.E.Schulz
CONVOLVULACEAE	Nolletia ciliaris (DC.) Steetz
CONVOLVULACEAE	Ocimum americanum L. var. americanum
CONVOLVULACEAE	Ocimum filamentosum Forssk.
CONVOLVULACEAE	Striga gesnerioides (Willd.) Vatke
CONVOLVULACEAE	Sutera griquensis Hiern
CONVOLVULACEAE	Sutherlandia frutescens (L.) R.Br.
CRASSULACEAE	Euphorbia mauritanica L. var. mauritanica
CRASSULACEAE	Terminalia sericea Burch. ex DC.
CRASSULACEAE	Tetragonia calycina Fenzl
CRASSULACEAE	Thesium hystricoides A.W.Hill
CUCURBITACEAE	Aerva leucura Moq.
CUCURBITACEAE	Ehretia alba Retief & A.E.van Wyk
CUCURBITACEAE	Eragrostis barrelieri Daveau
CUCURBITACEAE	Eragrostis biflora Hack. ex Schinz
CUCURBITACEAE	Eragrostis capensis (Thunb.) Trin.
CUCURBITACEAE	Euclea crispa (Thunb.) Gürke subsp. ovata (Burch.) F.White
CUCURBITACEAE	Felicia namaquana (Harv.) Merxm.





Family	Species Name
CUCURBITACEAE	Fingerhuthia africana Lehm.
CUCURBITACEAE	Fissidens erosulus (Müll.Hal.) Paris
CUCURBITACEAE	Thesium hystrix A.W.Hill
CYPERACEAE	Commelina africana L. var. barberae (C.B.Clarke) C.B.Clarke
CYPERACEAE	Cyamopsis serrata Schinz
CYPERACEAE	Cymbopogon pospischilii (K.Schum.) C.E.Hubb.
CYPERACEAE	Gnidia polycephala (C.A.Mey.) Gilg
CYPERACEAE	Gomphocarpus fruticosus (L.) Aiton f. subsp. fruticosus
CYPERACEAE	Gomphocarpus tomentosus Burch. subsp. tomentosus
CYPERACEAE	Gomphrena celosioides Mart.
CYPERACEAE	Grewia flava DC.
CYPERACEAE	Gymnosporia buxifolia (L.) Szyszyl.
CYPERACEAE	Helichrysum argyrosphaerum DC.
CYPERACEAE	Helichrysum caespititium (DC.) Harv.
CYPERACEAE	Helichrysum cerastioides DC. var. cerastioides
CYPERACEAE	Helichrysum lineare DC.
CYPERACEAE	Helichrysum nudifolium (L.) Less. var. nudifolium
CYPERACEAE	Helichrysum spiciforme DC.
CYPERACEAE	Helichrysum zeyheri Less.
CYPERACEAE	Helinus spartioides (Engl.) Schinz ex Engl.
CYPERACEAE	Heliophila suavissima Burch. ex DC.
CYPERACEAE	Heliotropium nelsonii C.H.Wright
CYPERACEAE	Tragus berteronianus Schult.
EBENACEAE	Indigofera comosa N.E.Br.
EBENACEAE	Indigofera daleoides Benth. ex Harv. var. daleoides
EBENACEAE	Indigofera flavicans Baker
EBENACEAE	Melolobium humile Eckl. & Zeyh.
EBENACEAE	Melolobium macrocalyx Dummer var. macrocalyx
EBENACEAE	Melolobium microphyllum (L.f.) Eckl. & Zeyh.
ELATINACEAE	Citrullus lanatus (Thunb.) Matsum. & Nakai
ELATINACEAE	Clematis brachiata Thunb.
EQUISETACEAE	Kyphocarpa angustifolia (Moq.) Lopr.
ERIOSPERMACEAE	Melinis repens (Willd.) Zizka subsp. grandiflora (Hochst.) Zizka
EUPHORBIACEAE	Felicia muricata (Thunb.) Nees subsp. cinerascens Grau
EUPHORBIACEAE	Merremia verecunda Rendle
EUPHORBIACEAE	Microloma armatum (Thunb.) Schltr. var. burchellii (N.E.Br.) Bruyns
EUPHORBIACEAE	Monechma divaricatum (Nees) C.B.Clarke





Family	Species Name
EUPHORBIACEAE	Monechma genistifolium (Engl.) C.B.Clarke subsp. australe (P.G.Mey.) Munday
EUPHORBIACEAE	Monechma incanum (Nees) C.B.Clarke
EUPHORBIACEAE	Monsonia angustifolia E.Mey. ex A.Rich.
EUPHORBIACEAE	Montinia caryophyllacea Thunb.
FABACEAE	Acacia erioloba E.Mey.
FABACEAE	Acacia haematoxylon Willd.
FABACEAE	Acacia hereroensis Engl.
FABACEAE	Acacia karroo Hayne
FABACEAE	Achyranthes aspera L. var. aspera
FABACEAE	Achyranthes aspera L. var. pubescens (Moq.) C.C.Towns.
FABACEAE	Commelina livingstonii C.B.Clarke
FABACEAE	Cyperus capensis (Steud.) Endl.
FABACEAE	Deverra burchellii (DC.) Eckl. & Zeyh.
FABACEAE	Dianthus namaensis Schinz var. dinteri (Schinz) S.S.Hooper
FABACEAE	Euphorbia peplus L.
FABACEAE	Euphorbia pseudotuberosa Pax
FABACEAE	Euphorbia wilmaniae Marloth
FABACEAE	Eustachys paspaloides (Vahl) Lanza & Mattei
FABACEAE	Evolvulus alsinoides (L.) L.
FABACEAE	Felicia clavipilosa Grau subsp. clavipilosa
FABACEAE	Felicia fascicularis DC.
FABACEAE	Felicia filifolia (Vent.) Burtt Davy subsp. filifolia
FABACEAE	Foveolina dichotoma (DC.) Källersjö
FABACEAE	Galenia meziana K.Müll.
FABACEAE	Jamesbrittenia atropurpurea (Benth.) Hilliard subsp. atropurpurea
FABACEAE	Jamesbrittenia integerrima (Benth.) Hilliard
FABACEAE	Solanum tomentosum L. var. tomentosum
FABACEAE	Sonchus oleraceus L.
FABACEAE	Spergularia media (L.) C.Presl
FABACEAE	Sphedamnocarpus pruriens (A.Juss.) Szyszyl. subsp. pruriens
FABACEAE	Sporobolus acinifolius Stapf
FABACEAE	Sporobolus fimbriatus (Trin.) Nees
FABACEAE	Sporobolus ioclados (Trin.) Nees
FABACEAE	Stachys burchelliana Launert
FABACEAE	Stachys spathulata Burch. ex Benth.
FABACEAE	Stipagrostis ciliata (Desf.) De Winter var. capensis (Trin. &





Family	Species Name
	Rupr.) De Winter
FABACEAE	Stipagrostis obtusa (Delile) Nees
FABACEAE	Stipagrostis uniplumis (Licht.) De Winter var. neesii (Trin. & Rupr.) De Winter
FABACEAE	Striga bilabiata (Thunb.) Kuntze subsp. bilabiata
FABACEAE	Striga elegans Benth.
FISSIDENTACEAE	Panicum maximum Jacq.
GENTIANACEAE	Diospyros austro-africana De Winter var. microphylla (Burch.) De Winter
GISEKIACEAE	Plinthus sericeus Pax
GISEKIACEAE	Pogonarthria squarrosa (Roem. & Schult.) Pilg.
GISEKIACEAE	Pollichia campestris Aiton
GISEKIACEAE	Polygala leptophylla Burch. var. armata (Chodat) Paiva
GISEKIACEAE	Polygala seminuda Harv.
GISEKIACEAE	Pomaria lactea (Schinz) B.B.Simpson & G.P.Lewis
HYACINTHACEAE	Indigofera hololeuca Benth. ex Harv.
HYACINTHACEAE	Indigofera sessilifolia DC.
HYACINTHACEAE	Indigofera vicioides Jaub. & Spach var. vicioides
HYACINTHACEAE	Ipomoea obscura (L.) Ker Gawl. var. obscura
HYACINTHACEAE	Triraphis andropogonoides (Steud.) E.Phillips
IRIDACEAE	Chascanum hederaceum (Sond.) Moldenke var. hederaceum
IRIDACEAE	Chascanum pinnatifidum (L.f.) E.Mey. var. pinnatifidum
IRIDACEAE	Portulaca hereroensis Schinz
IRIDACEAE	Tribulus terrestris L.
IRIDACEAE	Tribulus zeyheri Sond. subsp. zeyheri
IRIDACEAE	Tricholaena monachne (Trin.) Stapf & C.E.Hubb.
IRIDACEAE	Trichoneura grandiglumis (Nees) Ekman
JUNCACEAE	Tarchonanthus obovatus DC.
JUNCACEAE	Tephrosia burchellii Burtt Davy
JUNCACEAE	Tephrosia longipes Meisn. subsp. longipes var. longipes
LAMIACEAE	Urochloa panicoides P.Beauv.
LAMIACEAE	Urochloa stolonifera (Gooss.) Chippind.
LAMIACEAE	Ursinia nana DC. subsp. nana
LAMIACEAE	Utricularia gibba L.
LOBELIACEAE	Wahlenbergia nodosa (H.Buek) Lammers
LOBELIACEAE	Withania somnifera (L.) Dunal
LOBELIACEAE	Xenostegia tridentata (L.) D.F.Austin & Staples subsp. angustifolia (Jacq.) Lejoly & Lisowski
LOPHIOCARPACEAE	Euclea undulata Thunb.





Family	Species Name
LOPHIOCARPACEAE	Euphorbia duseimata R.A.Dyer
MALVACEAE	Abutilon austro-africanum Hochr.
MALVACEAE	Abutilon betschuanicum Ulbr.
MALVACEAE	Abutilon dinteri Ulbr.
MALVACEAE	Abutilon rehmannii Baker f.
MALVACEAE	Euphorbia inaequilatera Sond. var. inaequilatera
MALVACEAE	Pupalia lappacea (L.) A.Juss. var. lappacea
MALVACEAE	Putterlickia pyracantha (L.) Szyszyl.
MALVACEAE	Schmidtia pappophoroides Steud.
MALVACEAE	Scirpoides dioeca (Kunth) Browning
MALVACEAE	Searsia burchellii (Sond. ex Engl.) Moffett
MALVACEAE	Searsia dregeana (Sond.) Moffett
MALVACEAE	Searsia erosa (Thunb.) Moffett
MALVACEAE	Sericorema sericea (Schinz) Lopr.
MALVACEAE	Setaria sphacelata (Schumach.) Stapf & C.E.Hubb. ex M.B.Moss var. torta (Stapf) Clayton
MALVACEAE	Setaria verticillata (L.) P.Beauv.
MALVACEAE	Sida chrysantha Ulbr.
MALVACEAE	Sida cordifolia L. subsp. cordifolia
MOLLUGINACEAE	Verbesina encelioides (Cav.) Benth. & Hook. var. encelioides
MOLLUGINACEAE	Vigna unguiculata (L.) Walp. subsp. unguiculata var. unguiculata
MOLLUGINACEAE	Viscum rotundifolium L.f.
MOLLUGINACEAE	Wahlenbergia androsacea A.DC.
MOLLUGINACEAE	Wahlenbergia denticulata (Burch.) A.DC. var. transvaalensis (Adamson) W.G.Welman
POACEAE	Aptosimum lineare Marloth & Engl. var. lineare
POACEAE	Aristida congesta Roem. & Schult. subsp. congesta
POACEAE	Asparagus Iaricinus Burch.
POACEAE	Asparagus nelsii Schinz
POACEAE	Barleria irritans Nees
POACEAE	Berkheya ferox O.Hoffm. var. tomentosa Roessler
POACEAE	Berula thunbergii (DC.) H.Wolff
POACEAE	Bidens pilosa L.
POACEAE	Brachiaria brizantha (A.Rich.) Stapf
POACEAE	Convolvulus multifidus Thunb.
POACEAE	Corallocarpus triangularis Cogn.
POACEAE	Crassula lanceolata (Eckl. & Zeyh.) Endl. ex Walp. subsp. transvaalensis (Kuntze) Toelken





Family	Species Name
POACEAE	Crotalaria griquensis L.Bolus
POACEAE	Cyperus margaritaceus Vahl var. margaritaceus
POACEAE	Dipcadi marlothii Engl.
POACEAE	Eragrostis chloromelas Steud.
POACEAE	Eragrostis curvula (Schrad.) Nees
POACEAE	Gazania krebsiana Less. subsp. arctotoides (Less.) Roessler
POACEAE	Geigeria brevifolia (DC.) Harv.
POACEAE	Geigeria filifolia Mattf.
POACEAE	Geigeria ornativa O.Hoffm. subsp. ornativa
POACEAE	Gisekia africana (Lour.) Kuntze var. africana
POACEAE	Gisekia pharnacioides L. var. pharnacioides
POACEAE	Gladiolus permeabilis D.Delaroche subsp. edulis (Burch. ex Ker Gawl.) Oberm.
POACEAE	Glossochilus burchellii Nees
POACEAE	Gnaphalium englerianum (O.Hoffm.) Hilliard & B.L.Burtt
POACEAE	Hibiscus fleckii Gürke
POACEAE	Hibiscus ludwigii Eckl. & Zeyh.
POACEAE	Hibiscus micranthus L.f. var. micranthus
POACEAE	Hibiscus pusillus Thunb.
POACEAE	Hirpicium echinus Less.
POACEAE	Hyparrhenia anamesa Clayton
POACEAE	Hypoestes forskaolii (Vahl) R.Br.
POACEAE	Juncus exsertus Buchenau
POACEAE	Juncus rigidus Desf.
POACEAE	Justicia puberula Immelman
POACEAE	Kalanchoe brachyloba Welw. ex Britten
POACEAE	Kalanchoe rotundifolia (Haw.) Haw.
POACEAE	Kedrostis africana (L.) Cogn.
POACEAE	Kleinia longiflora DC.
POACEAE	Kohautia caespitosa Schnizl. subsp. brachyloba (Sond.) D.Mantell
POACEAE	Kyllinga alba Nees
POACEAE	Lamarckia aurea (L.) Moench
POACEAE	Lantana rugosa Thunb.
POACEAE	Lapeirousia erythrantha (Klotzsch ex Klatt) Baker
POACEAE	Lapeirousia littoralis Baker subsp. caudata (Schinz) Goldblatt
POACEAE	Lapeirousia sandersonii Baker
POACEAE	Ledebouria apertiflora (Baker) Jessop





POACEAE Leptochloa fusca (L.) Kunth POACEAE Leucas capensis (Benth.) Engl. POACEAE Leysera tenella DC. POACEAE Limeum aethiopicum Burm.t. var. intermedium Friedrich POACEAE Limeum sethiopicum Burm.t. var. intermedium Friedrich POACEAE Limeum mysostis H. Walter var. myosotis Limeum myosotis H. Walter var. myosotis POACEAE Limeum viscosum (J. Gay) Fenzl subsp. transvaalense Friedrich POACEAE Lobelia erinus L. POACEAE Lobelia erinus L. POACEAE Lobelia erinus L. POACEAE Lobelia erinus L. POACEAE Lophiocarpus polystachyus Turcz. POACEAE Medicago laciniata (L.) Mill. var. laciniata POACEAE Medicago laciniata (L.) Mill. var. laciniata POACEAE Medicago laciniata (L.) Mill. var. laciniata POACEAE Melhania burchellii DC. Melhania burchellii DC. Melhania burchellii DC. Melhania virescens (K. Schum.) K. Schum. POACEAE Moraea polystachya (Goldblatt) Goldblatt POACEAE Moraea polystachya (Thunb.) Ker Gawl. POACEAE Nerine laticoma (Ker Gawl.) T. Durand & Schinz POACEAE Nidorella hottentotica DC. Oxygonum dregeanum Meisn. subsp. canescens (Sond.) Germish. var. canescens POACEAE Po	Family	Species Name
POACEAE Leysera tenella DC. Limeum aethiopicum Burm.f. var. intermedium Friedrich POACEAE Limeum menstratum (Fenzi) Heimerl var. fenestratum POACEAE Limeum myscotis H. Walter var. myosotis Limeum viscosum (J. Gay) Fenzl subsp. transvaalense Friedrich POACEAE Lobelia erinus L. POACEAE Lobelia erinus L. POACEAE Lobelia erinus L. POACEAE Lobelia erinus L. POACEAE Lophiocarpus polystachyus Turcz. POACEAE Lotononis crumanina Burch. ex Benth. Lycium cinereum Thunb. Lycium cinereum Thunb. Lycium pilifolium C.H. Wright POACEAE Lycium pilifolium C.H. Wright POACEAE Medicago laciniata (L.) Mill. var. laciniata POACEAE Medicago laciniata (L.) Mill. var. laciniata POACEAE Medicago laciniata (L.) Mill. var. laciniata Megaloprotachne albescens C.E. Hubb. Melhania burchellii DC. Melhania birroscens (K. Schum.) K. Schum. Melilous albus Medik. Moraea longistyla (Goldblatt) Goldblatt Moraea pallicia (Baker) Goldblatt POACEAE Moraea pallicia (Baker) Goldblatt POACEAE Moraea pallicia (Baker) Goldblatt POACEAE Noraea pallicia (Baker) Soldblatt POACEAE Noraea pallicia (Baker) T. Durand & Schinz Noraea polystachya (Thunb.) Ker Gawl. POACEAE Noraea polystachya (Thunb.) Ker Gaw	POACEAE	Leptochloa fusca (L.) Kunth
POACEAE Limeum aethiopicum Burm.f. var. intermedium Friedrich POACEAE Limeum fenestratum (Fenzl) Heimerl var. fenestratum POACEAE Limeum myososis H. Walter var. myosotis Limeum viscosum (J. Gay) Fenzl subsp. transvaalense Friedrich POACEAE Lobelia erinus L. POACEAE Lobelia termalis Thunb. Lobelia termalis Thunb. POACEAE Lotononis crumanina Burch. ex Benth. POACEAE Lotononis crumanina Burch. ex Benth. POACEAE Lotononis crumanina Burch. ex Benth. POACEAE Lotononis mumania Burch. ex Benth. POACEAE Lycium cinereum Thunb. POACEAE Lycium pilifolium C.H. Wright POACEAE Lycium pilifolium C.H. Wright POACEAE Medicago laciniata (L.) Mill. var. laciniata POACEAE Medicago laciniata (L.) Mill. var. laciniata POACEAE Melhania burchellii DC. POACEAE Melhania virescens (K. Schum.) K. Schum. POACEAE Melhania virescens (K. Schum.) K. Schum. POACEAE Moraea longistyla (Goldblatt) Goldblatt POACEAE Moraea pallida (Baker) Goldblatt POACEAE Moraea pallida (Baker) Goldblatt POACEAE Moraea polystachya (Thunb.) Ker Gawl. POACEAE Noireal laticoma (Ker Gawl.) T. Durand & Schinz POACEAE POACEAE Oxalis lawsonii F. Bolus POACEAE Panicum kalaharense Mez POACEAE Senecio consanguineus DC. POACEAE POACEAE Senecio consanguineus DC. POACEAE Senecio consanguineus DC. POACEAE Senecio consanguineus DC. POACEAE POACEAE Senecio consanguineus DC. POACEAE Senecio consanguineus DC. POACEAE POACEAE Senecio raenotifica (Hook.f.) Lopr. POACEAE POACEAE POACEAE Senecio raenotifica (Hook.f.) Lopr. POACEAE	POACEAE	Leucas capensis (Benth.) Engl.
POACEAE Limeum myosotis H.Walter var. myosotis POACEAE Limeum myosotis H.Walter var. myosotis POACEAE Limeum viscosum (J.Gay) Fenzl subsp. transvaalense Friedrich POACEAE Lobelia erinus L. POACEAE Lobelia thermalis Thunb. POACEAE Lophiccarpus polystachyus Turcz. POACEAE Lotononis crumanina Burch. ex Benth. POACEAE Lycium cinereum Thunb. POACEAE Lycium pilifolium C.H.Wright POACEAE Medicago laciniata (L.) Mill. var. laciniata POACEAE Melhania burchellii DC. POACEAE Melhania virescens (K.Schum.) K.Schum. POACEAE Melhania virescens (K.Schum.) K.Schum. POACEAE Moraea longistyla (Goldblatt) Goldblatt POACEAE Moraea pallida (Baker) Goldblatt POACEAE Moraea polystachya (Thunb.) Ker Gawl. POACEAE Norine alteicoma (Ker Gawl.) T.Durand & Schinz POACEAE Moraea polystachya (Thunb.) Ker Gawl. POACEAE Norine laticoma (Ker Gawl.) T.Durand & Schinz POACEAE POACEAE Norine laticoma (Ker Gawl.) T.Durand & Schinz POACEAE POACEAE POACEAE POACEAE POACEAE POACEAE POACEAE POACEAE POACEAE Senicium coloratum Meisn. subsp. canescens (Sond.) Germish. var. canescens POACEAE POACEAE POACEAE POACEAE POACEAE Poaceae Panicum coloratum L. var. coloratum POACEAE Poac	POACEAE	Leysera tenella DC.
POACEAE Limeum myosotis H.Walter var. myosotis POACEAE Limeum viscosum (J.Gay) Fenzl subsp. transvaalense Friedrich POACEAE Lobelia terinus L. POACEAE Lobelia terinus L. POACEAE Lophiocarpus polystachyus Turcz. POACEAE Lotononis crumanina Burch. ex Benth. POACEAE Lycium cinereum Thrub. POACEAE Lycium pilifolium C.H.Wright POACEAE Medicago laciniata (L.) Mill. var. laciniata POACEAE Melhania burchellii DC. POACEAE Melhania burchellii DC. POACEAE Melhania virescens (K.Schum.) K.Schum. POACEAE Mellania albus Medik. POACEAE Moraea pallida (Baker) Goldblatt POACEAE Moraea pollida (Baker) Goldblatt POACEAE Moraea pollida (Baker) Trunb.) Ker Gawl. POACEAE Norine laticoma (Ker Gawl.) T.Durand & Schinz POACEAE Norine laticoma (Ker Gawl.) T.Durand & Schinz POACEAE POACEAE Norine laticoma (Mer Gawl.) T.Durand & Schinz POACEAE Senecio consanguineus DC. POACEAE Senecio inaequiclens DC. POACEAE Trianthema parvifolia E.Mey. ex Sond. var. parvifolia POACEAE Urelytrum agropyroides (Hack.) Hack.	POACEAE	Limeum aethiopicum Burm.f. var. intermedium Friedrich
Limeum viscosum (J.Gay) Fenzl subsp. transvaalense Friedrich	POACEAE	Limeum fenestratum (Fenzl) Heimerl var. fenestratum
POACEAE POACEAE Lobelia trinus L. Lobelia trinus	POACEAE	Limeum myosotis H.Walter var. myosotis
POACEAE Lobelia thermalis Thunb. POACEAE Lophiocarpus polystachyus Turcz. POACEAE Lotononis crumanina Burch. ex Benth. POACEAE Lycium cinereum Thunb. POACEAE Lycium pilifolium C.H.Wright POACEAE DAGEAE Lycium pilifolium C.H.Wright POACEAE Medicago laciniata (L.) Mill. var. laciniata POACEAE Medicago laciniata (L.) Mill. var. laciniata POACEAE Medicago laciniata (L.) Mill. var. laciniata POACEAE Melhania burchellii DC. POACEAE Melhania virescens (K.Schum.) K.Schum. POACEAE Melhania virescens (K.Schum.) K.Schum. POACEAE Melilotus albus Medik. POACEAE Moraea longistyla (Goldblatt) Goldblatt POACEAE Moraea polystachya (Thunb.) Ker Gawl. POACEAE Norine laticoma (Ker Gawl.) T.Durand & Schinz POACEAE Nidorella hottentotica DC. POACEAE Oxalis lawsonii F.Bolus POACEAE POACEAE POACEAE POACEAE POACEAE POACEAE POACEAE Poacium coloratum L. var. coloratum POACEAE POACEAE Poaceae Poaceae Poaceae Poaceae Senecio consangineus DC. POACEAE Senecio inaequidens DC. POACEAE Trianthema parvifolia E.Mey. ex Sond. var. parvifolia POACEAE Trochomeria debilis (Sond.) Hook.f.	POACEAE	
POACEAE Lophiocarpus polystachyus Turcz. POACEAE Lotononis crumanina Burch. ex Benth. POACEAE Lycium cinereum Thunb. Lycium pilifolium C.H. Wright POACEAE Medicago laciniata (L.) Mill. var. laciniata POACEAE Megaloprotachne albescens C.E. Hubb. POACEAE Melhania burchellii DC. POACEAE Melhania virescens (K. Schum.) K. Schum. POACEAE Moraea longistyla (Goldblatt) Goldblatt POACEAE Moraea pallida (Baker) Goldblatt POACEAE Moraea polystachya (Thunb.) Ker Gawl. POACEAE Nerine laticoma (Ker Gawl.) T. Durand & Schinz POACEAE Nidorella hottentotica DC. POACEAE Oxalis lawsonii F. Bolus POACEAE Oxygonum dregeanum Meisn. subsp. canescens (Sond.) Germish. var. canescens POACEAE POACEAE POACEAE POACEAE POACEAE POACEAE POACEAE Senecio consanguineus DC. POACEAE Senecio inaequidens DC. Sona italica Mill. subsp. arachoides (Burch.) Lock POACEAE Senecio inaequidens DC. POACEAE Senecio inaequidens DC. POACEAE Senecio inaequidens DC. Sona italica Mill. subsp. arachoides (Burch.) Lock POACEAE POACEAE Senecio inaequidens DC. POACEAE Senecio inaequidens DC. POACEAE Senecio inaequidens DC. POACEAE Senecio inaequidens DC. POACEAE	POACEAE	Lobelia erinus L.
POACEAE Lotononis crumanina Burch. ex Benth. POACEAE Lycium cinereum Thunb. POACEAE Lycium pilifolium C.H.Wright POACEAE Medicago laciniata (L.) Mill. var. laciniata POACEAE Megaloprotachne albescens C.E.Hubb. POACEAE Melhania burchellii DC. POACEAE Melhania virescens (K.Schum.) K.Schum. POACEAE Melhania virescens (K.Schum.) K.Schum. POACEAE Melliotus albus Medik. POACEAE Moraea longistyla (Goldblatt) Goldblatt POACEAE Moraea pallida (Baker) Goldblatt POACEAE Moraea polystachya (Thunb.) Ker Gawl. POACEAE Norine laticoma (Ker Gawl.) T.Durand & Schinz POACEAE POACEAE Nalis lawsonii F.Bolus POACEAE Oxygonum dregeanum Meisn. subsp. canescens (Sond.) Germish. var. canescens POACEAE Senecio consanguineus DC. POACEAE Senecio inaequidens DC. Sona italica Mill. subsp. arachoides (Burch.) Lock POACEAE Senera remotiflora (Hook.f.) Lopr. POACEAE POACEAE Senia italica Mill. subsp. arachoides (Burch.) Lock POACEAE POACEAE Senia italica Mill. subsp. arachoides (Burch.) Lock POACEAE POACEAE Senia italica Mill. subsp. arachoides (Burch.) Lock POACEAE POACEAE Senia italica Mill. subsp. arachoides (Burch.) Lock POACEAE POACEAE Trianthema parvifolia E.Mey. ex Sond. var. parvifolia POACEAE Trianthema parvifolia E.Mey. ex Sond. var. parvifolia POACEAE Trianthema parvifolia E.Mey. ex Sond. var. parvifolia	POACEAE	Lobelia thermalis Thunb.
POACEAE Lycium cinereum Thunb. Lycium piiriolium C.H.Wright POACEAE Lycium piiriolium C.H.Wright POACEAE Medicago laciniata (L.) Mill. var. laciniata POACEAE Megaloprotachne albescens C.E.Hubb. POACEAE Melhania burchellii DC. POACEAE Melhania virescens (K.Schum.) K.Schum. POACEAE Melilotus albus Medik. POACEAE Moraea longistyla (Goldblatt) Goldblatt POACEAE Moraea pallida (Baker) Goldblatt POACEAE Moraea polystachya (Thunb.) Ker Gawl. POACEAE Nerine laticoma (Ker Gawl.) T.Durand & Schinz POACEAE Nidorella hottentotica DC. POACEAE Oxalis lawsonii F.Bolus POACEAE Senecio consanguineus DC. POACEAE POACEAE Senecio inaequidens DC. POACEAE Senecio inaequidens Peyr. POACEAE Senicorema remotiflora (Hook.f.) Lopr. POACEAE POACEAE Trianthema parvifolia E.Mey. ex Sond. var. parvifolia POACEAE Trianthema parvifolia E.Mey. ex Sond. var. parvifolia POACEAE Trochomeria debilis (Sond.) Hook.f. POACEAE Urelytrum agropyroides (Hack.) Hack.	POACEAE	Lophiocarpus polystachyus Turcz.
POACEAE Lycium pilifolium C.H.Wright POACEAE DACEAE Lycium pilifolium C.H.Wright POACEAE Medicago laciniata (L.) Mill. var. laciniata POACEAE Megaloprotachne albescens C.E.Hubb. POACEAE Melhania burchellii DC. POACEAE Melhania virescens (K.Schum.) K.Schum. POACEAE Melilotus albus Medik. POACEAE Moraea longistyla (Goldblatt) Goldblatt POACEAE Moraea pallida (Baker) Goldblatt POACEAE Moraea polystachya (Thunb.) Ker Gawl. POACEAE Nerine laticoma (Ker Gawl.) T.Durand & Schinz POACEAE Nais lawsonii F.Bolus POACEAE POACEAE DASIIS lawsonii F.Bolus POACEAE Senecio consanguineus DC. POACEAE POACEAE Senecio inaequidens DC. POACEAE POACEAE POACEAE Senecio inaequidens DC. POACEAE POACEAE Senecio inaequidens DC. POACEAE POACEAE	POACEAE	Lotononis crumanina Burch. ex Benth.
POACEAE Lycium pilifolium C.H.Wright POACEAE Medicago laciniata (L.) Mill. var. laciniata POACEAE Megaloprotachne albescens C.E.Hubb. POACEAE Melhania burchellii DC. POACEAE Melhania virescens (K.Schum.) K.Schum. POACEAE Meliotus albus Medik. POACEAE Moraea longistyla (Goldblatt) Goldblatt POACEAE Moraea pallida (Baker) Goldblatt POACEAE Moraea polystachya (Thunb.) Ker Gawl. POACEAE Nerine laticoma (Ker Gawl.) T.Durand & Schinz POACEAE POACEAE Nidorella hottentotica DC. POACEAE Oxalis lawsonii F.Bolus Oxygonum dregeanum Meisn. subsp. canescens (Sond.) Germish. var. canescens POACEAE Panicum coloratum L. var. coloratum POACEAE Panicum kalaharense Mez POACEAE PoaceAE Senecio consanguineus DC. POACEAE Senecio inaequidens DC. POACEAE Senecio inaequidens DC. POACEAE Senecio inaequidens DC. POACEAE Senecio inaequidens DC. POACEAE Senecio inaequidense Peyr. POACEAE Solanum catombelense Peyr. POACEAE Trianthema parvifolia E.Mey. ex Sond. var. parvifolia POACEAE Trochomeria debilis (Sond.) Hook.f.	POACEAE	Lycium cinereum Thunb.
POACEAE Medicago laciniata (L.) Mill. var. laciniata POACEAE Megaloprotachne albescens C.E.Hubb. Melhania burchellii DC. POACEAE Melhania virescens (K.Schum.) K.Schum. POACEAE Meliotus albus Medik. POACEAE Moraea longistyla (Goldblatt) Goldblatt POACEAE Moraea pallida (Baker) Goldblatt POACEAE Moraea polystachya (Thunb.) Ker Gawl. POACEAE Nerine laticoma (Ker Gawl.) T.Durand & Schinz POACEAE Nidorella hottentotica DC. POACEAE Oxalis lawsonii F.Bolus Oxygonum dregeanum Meisn. subsp. canescens (Sond.) Germish. var. canescens POACEAE POACEAE POACEAE POACEAE POACEAE POACEAE POACEAE POACEAE Senecio consanguineus DC. POACEAE Senecio inaequidens DC. POACEAE Senecio inaequidens DC. POACEAE Senecio inaequidens DC. POACEAE Senoi inaequidens DC. POACEAE POACEAE Senoi inaequidens DC. POACEAE POACEAE POACEAE Senoi inaequidens DC. POACEAE POACEAE POACEAE Senoi inaequidens DC	POACEAE	Lycium hirsutum Dunal
POACEAE Megaloprotachne albescens C.E.Hubb. Melhania burchellii DC. Melhania virescens (K.Schum.) K.Schum. POACEAE Melilotus albus Medik. POACEAE Moraea longistyla (Goldblatt) Goldblatt POACEAE Moraea pallida (Baker) Goldblatt POACEAE Moraea polystachya (Thunb.) Ker Gawl. POACEAE Nerine laticoma (Ker Gawl.) T.Durand & Schinz POACEAE Nidorella hottentotica DC. POACEAE Oxalis lawsonii F.Bolus POACEAE POACEAE POACEAE POACEAE POACEAE Panicum coloratum L. var. coloratum POACEAE POACEAE POACEAE POACEAE Senecio consanguineus DC. POACEAE POACEAE Senecio inaequidens DC. POACEAE Senecio inaequidens DC. POACEAE POACEAE Senia italica Mill. subsp. arachoides (Burch.) Lock POACEAE POACEAE Sericorema remotiflora (Hook.f.) Lopr. POACEAE POACEAE Trianthema parvifolia E.Mey. ex Sond. var. parvifolia POACEAE Trochomeria debilis (Sond.) Hook.f. POACEAE Urelytrum agropyroides (Hack.) Hack.	POACEAE	Lycium pilifolium C.H.Wright
POACEAE POACEAE Melhania virescens (K.Schum.) K.Schum. POACEAE Meliotus albus Medik. POACEAE Moraea longistyla (Goldblatt) Goldblatt POACEAE Moraea pallida (Baker) Goldblatt POACEAE Moraea polystachya (Thunb.) Ker Gawl. POACEAE Moraea polystachya (Thunb.) Ker Gawl. POACEAE Nerine laticoma (Ker Gawl.) T.Durand & Schinz POACEAE Nidorella hottentotica DC. POACEAE POACEAE Oxalis lawsonii F.Bolus Oxygonum dregeanum Meisn. subsp. canescens (Sond.) Germish. var. canescens POACEAE POACEAE Panicum coloratum L. var. coloratum POACEAE Poaceae Poaceae Senecio consanguineus DC. POACEAE Senecio inaequidens DC. POACEAE Senecio inaequidens DC. POACEAE Senecio inaequidens DC. Solanum catombelense Peyr. POACEAE Solanum catombelense Peyr. POACEAE Trianthema parvifolia E.Mey. ex Sond. var. parvifolia POACEAE Trochomeria debilis (Sond.) Hook.f. Urelytrum agropyroides (Hack.) Hack.	POACEAE	Medicago laciniata (L.) Mill. var. laciniata
POACEAE Melhania virescens (K.Schum.) K.Schum. POACEAE Melilotus albus Medik. POACEAE Moraea longistyla (Goldblatt) Goldblatt POACEAE Moraea pallida (Baker) Goldblatt POACEAE Moraea polystachya (Thunb.) Ker Gawl. POACEAE Nerine laticoma (Ker Gawl.) T.Durand & Schinz POACEAE Nidorella hottentotica DC. POACEAE Oxalis lawsonii F.Bolus POACEAE Oxygonum dregeanum Meisn. subsp. canescens (Sond.) Germish. var. canescens POACEAE POACEAE Panicum coloratum L. var. coloratum POACEAE Panicum kalaharense Mez POACEAE Senecio consanguineus DC. POACEAE Senecio inaequidens DC. POACEAE Senna italica Mill. subsp. arachoides (Burch.) Lock POACEAE Sericorema remotiflora (Hook.f.) Lopr. POACEAE Solanum catombelense Peyr. POACEAE Trianthema parvifolia E.Mey. ex Sond. var. parvifolia POACEAE Trochomeria debilis (Sond.) Hook.f. POACEAE Urelytrum agropyroides (Hack.) Hack.	POACEAE	Megaloprotachne albescens C.E.Hubb.
POACEAE Melilotus albus Medik. POACEAE Moraea longistyla (Goldblatt) Goldblatt POACEAE Moraea pallida (Baker) Goldblatt POACEAE Moraea pallida (Baker) Goldblatt POACEAE Moraea polystachya (Thunb.) Ker Gawl. POACEAE Nerine laticoma (Ker Gawl.) T.Durand & Schinz POACEAE Nidorella hottentotica DC. POACEAE Oxalis lawsonii F.Bolus POACEAE Oxygonum dregeanum Meisn. subsp. canescens (Sond.) Germish. var. canescens POACEAE Panicum coloratum L. var. coloratum POACEAE Panicum kalaharense Mez POACEAE Senecio consanguineus DC. POACEAE Senecio inaequidens DC. POACEAE Senna italica Mill. subsp. arachoides (Burch.) Lock POACEAE Sericorema remotiflora (Hook.f.) Lopr. POACEAE Solanum catombelense Peyr. POACEAE Trianthema parvifolia E.Mey. ex Sond. var. parvifolia POACEAE Trochomeria debilis (Sond.) Hook.f. POACEAE Urelytrum agropyroides (Hack.) Hack.	POACEAE	Melhania burchellii DC.
POACEAE Moraea longistyla (Goldblatt) Goldblatt POACEAE Moraea pallida (Baker) Goldblatt POACEAE Moraea polystachya (Thunb.) Ker Gawl. POACEAE Nerine laticoma (Ker Gawl.) T.Durand & Schinz POACEAE Nidorella hottentotica DC. POACEAE Oxalis lawsonii F.Bolus POACEAE Oxygonum dregeanum Meisn. subsp. canescens (Sond.) Germish. var. canescens POACEAE Panicum coloratum L. var. coloratum POACEAE Panicum kalaharense Mez POACEAE Senecio consanguineus DC. POACEAE Senecio inaequidens DC. POACEAE Senecio inaequidens DC. POACEAE Senecio inaequidens DC. POACEAE Senona italica Mill. subsp. arachoides (Burch.) Lock POACEAE Sericorema remotiflora (Hook.f.) Lopr. POACEAE Solanum catombelense Peyr. POACEAE Trianthema parvifolia E.Mey. ex Sond. var. parvifolia POACEAE Trochomeria debilis (Sond.) Hook.f.	POACEAE	Melhania virescens (K.Schum.) K.Schum.
POACEAE Moraea pallida (Baker) Goldblatt POACEAE Moraea polystachya (Thunb.) Ker Gawl. POACEAE Nerine laticoma (Ker Gawl.) T.Durand & Schinz POACEAE Nidorella hottentotica DC. POACEAE Oxalis lawsonii F.Bolus POACEAE Oxygonum dregeanum Meisn. subsp. canescens (Sond.) Germish. var. canescens POACEAE Panicum coloratum L. var. coloratum POACEAE Panicum kalaharense Mez POACEAE Senecio consanguineus DC. POACEAE Senecio inaequidens DC. POACEAE Senna italica Mill. subsp. arachoides (Burch.) Lock POACEAE Sericorema remotiflora (Hook.f.) Lopr. POACEAE Solanum catombelense Peyr. POACEAE Trianthema parvifolia E.Mey. ex Sond. var. parvifolia POACEAE Trochomeria debilis (Sond.) Hook.f. POACEAE Urelytrum agropyroides (Hack.) Hack.	POACEAE	Melilotus albus Medik.
POACEAE Moraea polystachya (Thunb.) Ker Gawl. POACEAE Nerine laticoma (Ker Gawl.) T.Durand & Schinz POACEAE Nidorella hottentotica DC. POACEAE Oxalis lawsonii F.Bolus POACEAE Oxygonum dregeanum Meisn. subsp. canescens (Sond.) Germish. var. canescens POACEAE Panicum coloratum L. var. coloratum POACEAE Panicum kalaharense Mez POACEAE Senecio consanguineus DC. POACEAE Senecio inaequidens DC. POACEAE Senna italica Mill. subsp. arachoides (Burch.) Lock POACEAE Sericorema remotiflora (Hook.f.) Lopr. POACEAE Solanum catombelense Peyr. POACEAE Trianthema parvifolia E.Mey. ex Sond. var. parvifolia POACEAE Trochomeria debilis (Sond.) Hook.f. POACEAE Urelytrum agropyroides (Hack.) Hack.	POACEAE	Moraea longistyla (Goldblatt) Goldblatt
POACEAE Nerine laticoma (Ker Gawl.) T.Durand & Schinz Nidorella hottentotica DC. Oxalis lawsonii F.Bolus Oxygonum dregeanum Meisn. subsp. canescens (Sond.) Germish. var. canescens POACEAE Panicum coloratum L. var. coloratum POACEAE Panicum kalaharense Mez POACEAE POACEAE Senecio consanguineus DC. POACEAE Senecio inaequidens DC. POACEAE Senna italica Mill. subsp. arachoides (Burch.) Lock POACEAE Sericorema remotiflora (Hook.f.) Lopr. POACEAE Solanum catombelense Peyr. POACEAE Trianthema parvifolia E.Mey. ex Sond. var. parvifolia POACEAE Urelytrum agropyroides (Hack.) Hack.	POACEAE	Moraea pallida (Baker) Goldblatt
POACEAE POACEAE Oxalis lawsonii F.Bolus Oxygonum dregeanum Meisn. subsp. canescens (Sond.) Germish. var. canescens POACEAE Panicum coloratum L. var. coloratum POACEAE Panicum kalaharense Mez POACEAE POACEAE Senecio consanguineus DC. POACEAE Senecio inaequidens DC. POACEAE Senna italica Mill. subsp. arachoides (Burch.) Lock POACEAE Sericorema remotiflora (Hook.f.) Lopr. POACEAE Solanum catombelense Peyr. POACEAE Trianthema parvifolia E.Mey. ex Sond. var. parvifolia POACEAE Trochomeria debilis (Sond.) Hook.f. POACEAE Urelytrum agropyroides (Hack.) Hack.	POACEAE	Moraea polystachya (Thunb.) Ker Gawl.
POACEAE Oxalis lawsonii F.Bolus Oxygonum dregeanum Meisn. subsp. canescens (Sond.) Germish. var. canescens POACEAE Panicum coloratum L. var. coloratum POACEAE Panicum kalaharense Mez POACEAE Senecio consanguineus DC. POACEAE Senecio inaequidens DC. POACEAE Senna italica Mill. subsp. arachoides (Burch.) Lock POACEAE Sericorema remotiflora (Hook.f.) Lopr. POACEAE Solanum catombelense Peyr. POACEAE Trianthema parvifolia E.Mey. ex Sond. var. parvifolia POACEAE Trochomeria debilis (Sond.) Hook.f. POACEAE Urelytrum agropyroides (Hack.) Hack.	POACEAE	Nerine laticoma (Ker Gawl.) T.Durand & Schinz
POACEAE POACEAE POACEAE Panicum coloratum L. var. coloratum POACEAE Panicum kalaharense Mez POACEAE POACEAE POACEAE Senecio consanguineus DC. POACEAE Senecio inaequidens DC. POACEAE Senna italica Mill. subsp. arachoides (Burch.) Lock POACEAE POACEAE Sericorema remotiflora (Hook.f.) Lopr. POACEAE Solanum catombelense Peyr. POACEAE Trianthema parvifolia E.Mey. ex Sond. var. parvifolia POACEAE Trochomeria debilis (Sond.) Hook.f. POACEAE Urelytrum agropyroides (Hack.) Hack.	POACEAE	Nidorella hottentotica DC.
POACEAE Panicum coloratum L. var. coloratum POACEAE Panicum kalaharense Mez POACEAE POACEAE POACEAE Senecio consanguineus DC. POACEAE Senecio inaequidens DC. POACEAE Senna italica Mill. subsp. arachoides (Burch.) Lock POACEAE POACEAE Sericorema remotiflora (Hook.f.) Lopr. POACEAE Solanum catombelense Peyr. POACEAE Trianthema parvifolia E.Mey. ex Sond. var. parvifolia POACEAE Trochomeria debilis (Sond.) Hook.f. POACEAE Urelytrum agropyroides (Hack.) Hack.	POACEAE	Oxalis lawsonii F.Bolus
POACEAE POACEAE POACEAE Senecio consanguineus DC. Senecio inaequidens DC. POACEAE Senna italica Mill. subsp. arachoides (Burch.) Lock POACEAE Sericorema remotiflora (Hook.f.) Lopr. POACEAE Solanum catombelense Peyr. POACEAE Trianthema parvifolia E.Mey. ex Sond. var. parvifolia POACEAE Urelytrum agropyroides (Hack.) Hack.	POACEAE	
POACEAE Senecio consanguineus DC. POACEAE Senecio inaequidens DC. POACEAE Senna italica Mill. subsp. arachoides (Burch.) Lock POACEAE Sericorema remotiflora (Hook.f.) Lopr. POACEAE Solanum catombelense Peyr. POACEAE Trianthema parvifolia E.Mey. ex Sond. var. parvifolia POACEAE Trochomeria debilis (Sond.) Hook.f. Urelytrum agropyroides (Hack.) Hack.	POACEAE	Panicum coloratum L. var. coloratum
POACEAE Senecio inaequidens DC. Senna italica Mill. subsp. arachoides (Burch.) Lock POACEAE Sericorema remotiflora (Hook.f.) Lopr. POACEAE Solanum catombelense Peyr. POACEAE Trianthema parvifolia E.Mey. ex Sond. var. parvifolia POACEAE Trochomeria debilis (Sond.) Hook.f. Urelytrum agropyroides (Hack.) Hack.	POACEAE	Panicum kalaharense Mez
POACEAE Senna italica Mill. subsp. arachoides (Burch.) Lock POACEAE POACEAE Sericorema remotiflora (Hook.f.) Lopr. Solanum catombelense Peyr. POACEAE Trianthema parvifolia E.Mey. ex Sond. var. parvifolia POACEAE Trochomeria debilis (Sond.) Hook.f. Urelytrum agropyroides (Hack.) Hack.	POACEAE	Senecio consanguineus DC.
POACEAE Sericorema remotiflora (Hook.f.) Lopr. Solanum catombelense Peyr. POACEAE Trianthema parvifolia E.Mey. ex Sond. var. parvifolia POACEAE Trochomeria debilis (Sond.) Hook.f. Urelytrum agropyroides (Hack.) Hack.	POACEAE	Senecio inaequidens DC.
POACEAE Solanum catombelense Peyr. Trianthema parvifolia E.Mey. ex Sond. var. parvifolia POACEAE Trochomeria debilis (Sond.) Hook.f. POACEAE Urelytrum agropyroides (Hack.) Hack.	POACEAE	Senna italica Mill. subsp. arachoides (Burch.) Lock
POACEAE Trianthema parvifolia E.Mey. ex Sond. var. parvifolia POACEAE Trochomeria debilis (Sond.) Hook.f. POACEAE Urelytrum agropyroides (Hack.) Hack.	POACEAE	Sericorema remotiflora (Hook.f.) Lopr.
POACEAE Trochomeria debilis (Sond.) Hook.f. POACEAE Urelytrum agropyroides (Hack.) Hack.	POACEAE	Solanum catombelense Peyr.
POACEAE Urelytrum agropyroides (Hack.) Hack.	POACEAE	Trianthema parvifolia E.Mey. ex Sond. var. parvifolia
	POACEAE	Trochomeria debilis (Sond.) Hook.f.
PORTULACACEAE Aptosimum albomarginatum Marloth & Engl.	POACEAE	Urelytrum agropyroides (Hack.) Hack.
	PORTULACACEAE	Aptosimum albomarginatum Marloth & Engl.





Family	Species Name
RANUNCULACEAE	Elephantorrhiza elephantina (Burch.) Skeels
RHAMNACEAE	Salsola tuberculata (Moq.) Fenzl
RUBIACEAE	Asparagus suaveolens Burch.
RUBIACEAE	Tragia dioica Sond.
SCROPHULARIACEAE	Atriplex semibaccata R.Br. var. appendiculata Aellen
SCROPHULARIACEAE	Babiana bainesii Baker
SCROPHULARIACEAE	Babiana hypogaea Burch.
SCROPHULARIACEAE	Barleria bechuanensis C.B.Clarke
SCROPHULARIACEAE	Cyperus marlothii Boeckeler
SCROPHULARIACEAE	Tamarix parviflora DC.
SCROPHULARIACEAE	Tapinanthus oleifolius (J.C.Wendl.) Danser
SCROPHULARIACEAE	Tarchonanthus camphoratus L.
SINOPTERIDACEAE	Diheteropogon amplectens (Nees) Clayton var. amplectens
SOLANACEAE	Heliotropium ovalifolium Forssk.
THYMELAEACEAE	Pteronia glauca Thunb.
VERBENACEAE	Dicoma kurumanii S.Ortiz & Netnou
VERBENACEAE	Dicoma macrocephala DC.
VERBENACEAE	Digitaria eriantha Steud.
VERBENACEAE	Digitaria polyphylla Henrard
VERBENACEAE	Triaspis hypericoides (DC.) Burch. subsp. hypericoides
VERBENACEAE	Tribulus excrucians Wawra
Source: POSA	







APPENDIX B

Mammals potentially occurring in the study area.





Scientific Name	Common Name	IUCN – Regional Status	NEMBA TOPS List (2013)	Northern Cape – Protected Species (2009)
Macroscelides proboscideus	Round-eared Sengi	-	-	Protected
Elephantulus intufi	Bushveld Sengi	-	-	Protected
Atelerix frontalis	Southern African Hedgehog	Near Threatened	-	Specially Protected
Crocidura cyanea	Reddish-grey Musk Shrew	-	-	Protected
Crocidura hirta	Lesser Red Mush Shrew	-	-	Protected
Nycteris thebaica	Egyptian Slit-faced Bat	-	-	Protected
Rhinolophus clivosus	Geoffroy's Horseshoe bat	Near Threatened	-	Protected
Miniopterus schreibersii	Schreibers;s long-fingered Bat	Near Threatened	-	Protected
Neoromicia capensis	Cape Serotine Bat	-	-	Protected
Tadarida aeqyptiaca	Egyptian Free-tailed Bat	-	-	Protected
Papio cynocephalus urisinus	Chacma Baboon	-	-	-
Manis temminckii	Pangolin	Vulnerable	Vulnerable	Specially Protected
Lepus capensis	Cape Hare	-	-	Protected
Lepus saxatilis	Scrub Hare	-	-	Protected
Xerus inauris	Ground Squirrel	-	-	-
Graphiurus ocularis	Spectacled Dormouse	-	-	-
Pedetes capensis	Springhare	-	-	-
Cryptomys hottentotus	Common Mole-rat	-	-	-
Cryptomys africaeaustralis	Porcupine	_	_	-
Zelotomys woosnami	Woosnam's Desert Rat	_	_	_
Saccostomus campestris	Pouched Mouse	_	_	_
Staetomys krebsii	Kreb's Fat Mouse	_	_	_
Dendromus melanotis	Grey Climbing Mouse	_	_	Protected
Malacothix typica	Gerbil Mouse	-	_	Protected
Desmodillus auricularis	Cape Short-tailed Gerbil	-	_	Protected
Gerbillurus paeba	Hairy-footed gerbil	_	_	Protected
Tatera leucogaster	Bushveld Gerbil	_	_	Protected
Tatera brantsii	Highveld Gerbil	-	_	Protected
			-	Flotected
Micaelamys namaquensis	Namaqua Rock Mouse Red Veld Rat	-	-	Protected
Aethomys chrysophilus		-	-	Protected
Rhabdomys pumilio	Four-stripped Grass Mouse	-	-	-
Mus indutus	Desert Pygmy Mouse	-	-	- Duesta eta d
Thallomys paedulcus	Acacia Rat	-	-	Protected
Mastomys natalensis/coucha	Multimammate mouse	-	-	-
Parotomys brantsii	Brant's Whistling Rat	-	-	-
Otomys irroratus	Vlei Rat	-	-	Protected
Vulpes chama	Cape Fox	-	Protected	Specially Protected
Tocyon megalotis	Bat-eared Fox	-	Protected	-
Canis mesomelas	Black-backed Jackal	-	-	-
Mellivora capensis	Honey Badger	Near Threatened	-	Specially Protected
Poecilogale albinucha	African Striped Weasel	-	-	Specially Protected
Ictonyx striatus	Striped Polecat	-	-	Specially Protected
Galerella sanguinea	Slender Mongoose	-	-	Protected
Cynictis penicillata	Yellow Mongoose	-	-	Protected
Suricata suricatta	Suricate	-	-	Protected
Geneta genetta	Small-spotted Genet	-	-	
Parahyaena brunnea	Brown Hyaena	-	Protected	Specially Protected
Proteles cristatus	Aardwolf	-	-	Specially Protected
Felis silvestris lybica	African Wild Cate	-	-	-





Scientific Name	Common Name	IUCN – Regional Status	NEMBA TOPS List (2013)	Northern Cape – Protected Species (2009)
Felis nigripes	Small-spotted Cat	-	Protected	Specially Protected
Caracal caracal	Caracal	-	-	Specially Protected
Acinonyx jubatus	Cheetah	Vulnerable	Vulnerable	Specially Protected
Panthera pardus	Leopard	-	Protected	Specially Protected
Orycteropus afer	Aardvark	-	Protected	Specially Protected
Procavia capensis	Rock Dassie	-	-	Protected
Tragelaphus strepsiceros	Kudu	-	-	Protected
Oryx gazelle	Gemsbok	-	Protected	Protected
Antidorcas marsupialis	Springbok	-	-	Protected
Oreotragus oreotragus	Klipspringer	-	Protected	Protected
Raphicerus capestris	Steenbok	-	-	Protected
Sylvicapra grimmia	Common Duiker	-	-	Protected
Source: Species distributions ba	ased on Stuart & Stuart (2007)			<u>-</u>







APPENDIX C

Birds previously recorded in the study area according to data presented by the SABAP2.





Scientific Name	Common Name	IUCN – Regional Status	NEMBA TOPS List (2013)	Northern Cape – Protected Species (2009)
Acridotheres tristis	Myna, Common	-	-	Protected
Acrocephalus arundinaceus	Reed-Warbler, Great	-	-	Protected
Acrocephalus baeticatus	Reed-Warbler, African	-	-	Protected
Acrocephalus gracilirostris	Swamp-Warbler, Lesser	-	-	Protected
Acrocephalus schoenobaenus	Warbler, Sedge	-	-	Protected
Actitis hypoleucos	Sandpiper, Common	-	-	Protected
Afrotis afraoides	Korhaan, Northern Black	-	-	Protected
Alcedo cristata	Kingfisher, Malachite	-	-	Protected
Alopochen aegyptiacus	Goose, Egyptian	-	-	Protected
Amadina erythrocephala	Finch, Red-headed	-	-	Protected
Amaurornis flavirostris	Crake, Black	-	-	Protected
Anas capensis	Teal, Cape	-	-	Protected
Anas erythrorhyncha	Teal, Red-billed	-	-	Protected
Anas hottentota	Teal, Hottentot	-	-	Protected
Anas smithii	Shoveler, Cape	-	-	Protected
Anhinga rufa	Darter, African	-	-	Protected
Anthoscopus minutus	Penduline-Tit, Cape	-	-	Protected
Anthus cinnamomeus	Pipit, African	-	-	Protected
Anthus similis	Pipit, Long-billed	-	-	Protected
Anthus vaalensis	Pipit, Buffy	-	-	Protected
Apus affinis	Swift, Little	-	-	Protected
Apus apus	Swift, Common	-	-	Protected
Apus bradfieldi	Swift, Bradfield's	-	-	Protected
Apus caffer	Swift, White-rumped	-	-	Protected
Aquila pennatus	Eagle, Booted	-	-	Specially Protected
Aquila rapax	Eagle, Tawny	Endangered	-	Specially Protected
Aquila verreauxii	Eagle, Verreaux's	Vulnerable	-	Specially Protected
Ardea cinerea	Heron, Grey	-	-	Protected
Ardea melanocephala	Heron, Black-headed	-	-	Protected
Ardea purpurea	Heron, Purple	-	-	Protected
Ardeola ralloides	Heron, Squacco			Protected
Ardeotis kori	Bustard, Kori	Near Threatened	Protected	Protected
Batis pririt	Batis, Pririt	-	-	Protected
Bostrychia hagedash	Ibis, Hadeda	-	-	Protected
Bradornis infuscatus	Flycatcher, Chat	-	-	Protected
Bradornis mariquensis	Flycatcher, Marico	-	-	Protected
Bubo africanus	Eagle-Owl, Spotted	-	-	Specially Protected





Scientific Name	Common Name	IUCN – Regional Status	NEMBA TOPS List (2013)	Northern Cape – Protected Species (2009)
Bubo lacteus	Eagle-Owl, Verreaux's	-	-	Specially Protected
Bubulcus ibis	Egret, Cattle	-	-	Protected
Burhinus capensis	Thick-knee, Spotted	-	-	Protected
Buteo vulpinus	Buzzard, Steppe	-	-	Specially Protected
Calandrella cinerea	Lark, Red-capped	-	-	Protected
Calendulauda africanoides	Lark, Fawn-coloured	-	-	Protected
Calendulauda sabota	Lark, Sabota	-	-	Protected
Calidris minuta	Stint, Little	-	-	Protected
Campethera abingoni	Woodpecker, Golden-tailed	-	-	Protected
Caprimulgus europaeus	Nightjar, European	-	-	Specially Protected
Caprimulgus rufigena	Nightjar, Rufous-cheeked	-	-	Specially Protected
Centropus burchellii	Coucal, Burchell's	-	-	Protected
Centropus superciliosus	Coucal, White-browed	-	-	Protected
Cercomela familiaris	Chat, Familiar	-	-	Protected
Cercotrichas coryphoeus	Scrub-Robin, Karoo	-	-	Protected
Cercotrichas paena	Scrub-Robin, Kalahari	-	-	Protected
Ceryle rudis	Kingfisher, Pied	-	-	Protected
Charadrius hiaticula	Plover, Common Ringed	-	-	Protected
Charadrius pecuarius	Plover, Kittlitz's	-	-	Protected
Charadrius tricollaris	Plover, Three-banded	-	-	Protected
Chersomanes albofasciata	Lark, Spike-heeled	-	-	Protected
Chlidonias leucopterus	Tern, White-winged	-	-	Protected
Chrysococcyx caprius	Cuckoo, Diderick			Protected
Ciconia abdimii	Stork, Abdim's	Near Threatened		Protected
Ciconia nigra	Stork, Black	Vulnerable		Specially Protected
Cinnyris fuscus	Sunbird, Dusky	-	-	Protected
Cinnyris mariquensis	Sunbird, Marico	-	-	Protected
Cinnyris talatala	Sunbird, White-bellied	-	-	Protected
Circaetus pectoralis	Snake-Eagle, Black-chested	-	-	Specially Protected
Cisticola aridulus	Cisticola, Desert	-	-	Protected
Cisticola fulvicapilla	Neddicky, Neddicky	-	-	Protected
Cisticola juncidis	Cisticola, Zitting	-	-	Protected
Cisticola rufilatus	Cisticola, Tinkling	-	-	Protected
Cisticola tinniens	Cisticola, Levaillant's	-	-	Protected
Clamator jacobinus	Cuckoo, Jacobin	-	-	Protected
Colius colius	Mousebird, White-backed	-	-	Protected
Columba guinea	Pigeon, Speckled	-	-	Protected





Scientific Name	Common Name	IUCN – Regional Status	NEMBA TOPS List (2013)	Northern Cape – Protected Species (2009)
Columba livia	Dove, Rock	-	-	Protected
Coracias garrulus	Roller, European	-	-	Protected
Coracias naevius	Roller, Purple	-	-	Protected
Corvus albus	Crow, Pied	-	-	Protected
Corvus capensis	Crow, Cape	-	-	Protected
Corythaixoides concolor	Go-away-bird, Grey	-	-	Protected
Cossypha caffra	Robin-Chat, Cape	-	-	Protected
Coturnix coturnix	Quail, Common	-	-	Protected
Creatophora cinerea	Starling, Wattled	-	-	Protected
Crithagra atrogularis	Canary, Black-throated	-	-	Protected
Crithagra flaviventris	Canary, Yellow	-	-	Protected
Cuculus clamosus	Cuckoo, Black	-	-	Protected
Cursorius rufus	Courser, Burchell's	Vulnerable	-	Protected
Cypsiurus parvus	Palm-Swift, African	-	-	Protected
Dendrocygna bicolor	Duck, Fulvous	-	-	Protected
Dendrocygna viduata	Duck, White-faced	-	-	Protected
Dendropicos fuscescens	Woodpecker, Cardinal	-	-	Protected
Dendropicos namaquus	Woodpecker, Bearded	-	-	Protected
Dicrurus adsimilis	Drongo, Fork-tailed	-	-	Protected
Egretta alba	Egret, Great	-	-	Protected
Egretta garzetta	Egret, Little	-	-	Protected
Egretta intermedia	Egret, Yellow-billed	-	-	Protected
Elanus caeruleus	Kite, Black-shouldered	-	-	Specially Protected
Emberiza capensis	Bunting, Cape	-	-	Protected
Emberiza flaviventris	Bunting, Golden-breasted	-	-	Protected
Emberiza impetuani	Bunting, Lark-like	-	-	Protected
Emberiza tahapisi	Bunting, Cinnamon-breasted	-	-	Protected
Eremomela icteropygialis	Eremomela, Yellow-bellied	-	-	Protected
Eremopterix verticalis	Sparrowlark, Grey-backed	-	-	Protected
Estrilda astrild	Waxbill, Common	-	-	Protected
Estrilda erythronotos	Waxbill, Black-faced	-	-	Protected
Euplectes orix	Bishop, Southern Red	-	-	Protected
Falco biarmicus	Falcon, Lanner	Vulnerable	-	Specially Protected
Falco naumanni	Kestrel, Lesser	-	-	Specially Protected
Falco peregrinus	Falcon, Peregrine	-	-	Specially Protected
Falco rupicoloides	Kestrel, Greater	-	-	Specially Protected
Falco rupicolus	Kestrel, Rock	-	-	Specially Protected





Scientific Name	Common Name	IUCN – Regional Status	NEMBA TOPS List (2013)	Northern Cape – Protected Species (2009)
Fulica cristata	Coot, Red-knobbed	-	-	Protected
Gallinago nigripennis	Snipe, African	-	-	Protected
Gallinula chloropus	Moorhen, Common	-	-	Protected
Glaucidium perlatum	Owlet, Pearl-spotted	-	-	Specially Protected
Granatina granatina	Waxbill, Violet-eared	-	-	Protected
Gyps africanus	Vulture, White-backed	Endangered	Protected	Protected
Halcyon albiventris	Kingfisher, Brown-hooded	-	-	Protected
Halcyon chelicuti	Kingfisher, Striped	-	-	Protected
Himantopus himantopus	Stilt, Black-winged	-	-	Protected
Hippolais icterina	Warbler, Icterine	-	-	Protected
Hirundo albigularis	Swallow, White-throated	-	-	Protected
Hirundo cucullata	Swallow, Greater Striped	-	-	Protected
Hirundo fuligula	Martin, Rock	-	-	Protected
Hirundo rustica	Swallow, Barn	-	-	Protected
Hirundo semirufa	Swallow, Red-breasted	-	-	Protected
Hirundo spilodera	Cliff-Swallow, South African	-	-	Protected
Indicator indicator	Honeyguide, Greater	-	-	Protected
Ixobrychus minutus	Bittern, Little	-	-	Protected
Lagonosticta senegala	Firefinch, Red-billed	-	-	Protected
Lamprotornis nitens	Starling, Cape Glossy	-	-	Protected
Laniarius atrococcineus	Shrike, Crimson-breasted	-	-	Protected
Lanius collaris	Fiscal, Common	-	-	Protected
Lanius collurio	Shrike, Red-backed	-	-	Protected
Lanius minor	Shrike, Lesser Grey	-	-	Protected
Larus cirrocephalus	Gull, Grey-headed	-	-	Protected
Lophotis ruficrista	Korhaan, Red-crested	-	-	Protected
Lybius torquatus	Barbet, Black-collared	-	-	Protected
Macronyx capensis	Longclaw, Cape	-	-	Protected
Malcorus pectoralis	Warbler, Rufous-eared	-	-	Protected
Melierax canorus	Goshawk, Southern Pale Chanting	-	-	Specially Protected
Melierax gabar	Goshawk, Gabar	-	-	Specially Protected
Merops apiaster	Bee-eater, European	-	-	Protected
Merops bullockoides	Bee-eater, White-fronted	-	-	Protected
Merops hirundineus	Bee-eater, Swallow-tailed	-	-	Protected
Milvus aegyptius	Kite, Yellow-billed	-	-	Protected
Mirafra apiata	Lark, Cape Clapper	-	-	Protected





Scientific Name	Common Name	IUCN – Regional Status	NEMBA TOPS List (2013)	Northern Cape – Protected Species (2009)
Mirafra fasciolata	Lark, Eastern Clapper	-	-	Protected
Mirafra marjoriae	Lark, Agulhas Clapper	-	-	Protected
Monticola brevipes	Rock-Thrush, Short-toed	-	-	Protected
Motacilla aguimp	Wagtail, African Pied	-	-	Protected
Muscicapa striata	Flycatcher, Spotted	-	-	Protected
Myrmecocichla formicivora	Chat, Anteating	-	-	Protected
Neotis ludwigii	Bustard, Ludwig's	Endangered	Endangered	Specially Protected
Netta erythrophthalma	Pochard, Southern	-	-	Protected
Nilaus afer	Brubru, Brubru	-	-	Protected
Numida meleagris	Guineafowl, Helmeted	-	-	Protected
Nycticorax nycticorax	Night-Heron, Black-crowned	-	-	Protected
Oena capensis	Dove, Namaqua	-	-	Protected
Oenanthe monticola	Wheatear, Mountain	-	-	Protected
Oenanthe pileata	Wheatear, Capped	-	-	Protected
Onychognathus nabouroup	Starling, Pale-winged	-	-	Protected
Oriolus oriolus	Oriole, Eurasian Golden	-	-	Protected
Ortygospiza atricollis	Quailfinch, African	-	-	Protected
Oxyura maccoa	Duck, Maccoa	Near Threatened	-	Protected
Parisoma subcaeruleum	Tit-Babbler, Chestnut-vented	-	-	Protected
Parus cinerascens	Tit, Ashy	-	-	Protected
Passer diffusus	Sparrow, Southern Grey- headed	-	-	Protected
Passer domesticus	Sparrow, House	-	-	Protected
Passer griseus	Sparrow, Northern Grey- headed	-	-	Protected
Passer motitensis	Sparrow, Great	-	-	Protected
Phalacrocorax africanus	Cormorant, Reed	-	-	Protected
Phalacrocorax carbo	Cormorant, White-breasted	-	-	Protected
Philetairus socius	Weaver, Sociable	-	-	Protected
Philomachus pugnax	Ruff, Ruff	-	-	Protected
Phoenicopterus minor	Flamingo, Lesser	Near Threatened	-	Specially Protected
Phoenicopterus ruber	Flamingo, Greater	Near Threatened	-	Protected
Phylloscopus trochilus	Warbler, Willow	-	-	Protected
Pinarocorys nigricans	Lark, Dusky	-	-	Protected
Platalea alba	Spoonbill, African	-	-	Protected
Plectropterus gambensis	Goose, Spur-winged	-	-	Protected





Scientific Name	Common Name	IUCN – Regional Status	NEMBA TOPS List (2013)	Northern Cape – Protected Species (2009)
Plegadis falcinellus	Ibis, Glossy	-	-	Protected
Plocepasser mahali	Sparrow-Weaver, White- browed	-	-	Protected
Ploceus velatus	Masked-Weaver, Southern	-	-	Protected
Polemaetus bellicosus	Eagle, Martial	Endangered	Vulnerable	Specially Protected
Polihierax semitorquatus	Falcon, Pygmy	-	-	Specially Protected
Porphyrio madagascariensis	Swamphen, African Purple	-	-	Protected
Prinia flavicans	Prinia, Black-chested	-	-	Protected
Psophocichla litsipsirupa	Thrush, Groundscraper	-	-	Protected
Pternistis adspersus	Spurfowl, Red-billed	-	-	Protected
Pterocles bicinctus	Sandgrouse, Double-banded	-	-	Protected
Pterocles burchelli	Sandgrouse, Burchell's	-	-	Protected
Pterocles namaqua	Sandgrouse, Namaqua	-	-	Protected
Ptilopsus granti	Scops-Owl, Southern White- faced	-	-	Specially Protected
Pycnonotus nigricans	Bulbul, African Red-eyed	-	-	Protected
Pytilia melba	Pytilia, Green-winged	-	-	Protected
Quelea quelea	Quelea, Red-billed	-	-	Protected
Recurvirostra avosetta	Avocet, Pied	-	-	Protected
Rhinopomastus cyanomelas	Scimitarbill, Common	-	-	Protected
Rhinoptilus africanus	Courser, Double-banded	Near Threatened	-	Protected
Riparia cincta	Martin, Banded	-	-	Protected
Riparia paludicola	Martin, Brown-throated	-	-	Protected
Sagittarius serpentarius	Secretarybird, Secretarybird	Vulnerable	-	Specially Protected
Saxicola torquatus	Stonechat, African	-	-	Protected
Scleroptila levaillantoides	Francolin, Orange River	-	-	Protected
Scopus umbretta	Hamerkop, Hamerkop	-	-	Protected
Sigelus silens	Flycatcher, Fiscal	-	-	Protected
Spizocorys conirostris	Lark, Pink-billed	-	-	Protected
Sporopipes squamifrons	Finch, Scaly-feathered	-	-	Protected
Spreo bicolor	Starling, Pied	-	-	Protected
Stenostira scita	Flycatcher, Fairy	-	-	Protected
Streptopelia capicola	Turtle-Dove, Cape	-	-	Protected
Streptopelia semitorquata	Dove, Red-eyed	-	-	Protected
Streptopelia senegalensis	Dove, Laughing	-	-	Protected
Struthio camelus	Ostrich, Common	-	-	Protected
Sylvia borin	Warbler, Garden	-	-	Protected





Scientific Name	Common Name	IUCN – Regional Status	NEMBA TOPS List (2013)	Northern Cape – Protected Species (2009)
Sylvietta rufescens	Crombec, Long-billed	-	-	Protected
Tachybaptus ruficollis	Grebe, Little	-	-	Protected
Tadorna cana	Shelduck, South African	-	-	Protected
Tchagra australis	Tchagra, Brown-crowned	-	-	Protected
Telophorus zeylonus	Bokmakierie, Bokmakierie	-	-	Protected
Terpsiphone viridis	Paradise-Flycatcher, African	-	-	Protected
Thalassornis leuconotus	Duck, White-backed	-	-	Protected
Threskiornis aethiopicus	Ibis, African Sacred	-	Protected	Protected
Tockus leucomelas	Hornbill, Southern Yellow- billed	-	-	Protected
Tockus nasutus	Hornbill, African Grey	-	-	Protected
Trachyphonus vaillantii	Barbet, Crested	-	-	Protected
Tricholaema leucomelas	Barbet, Acacia Pied	-	-	Protected
Tringa glareola	Sandpiper, Wood	-	-	Protected
Tringa nebularia	Greenshank, Common	-	-	Protected
Tringa stagnatilis	Sandpiper, Marsh	-	-	Protected
Turdoides bicolor	Babbler, Southern Pied	-	-	Protected
Turdus olivaceus	Thrush, Olive	-	-	Protected
Turdus smithi	Thrush, Karoo	-	-	Protected
Tyto alba	Owl, Barn	-	-	Specially Protected
Upupa africana	Hoopoe, African	-	-	Protected
Urocolius indicus	Mousebird, Red-faced	-	-	Protected
Vanellus armatus	Lapwing, Blacksmith	-	-	Protected
Vanellus coronatus	Lapwing, Crowned	-	-	Protected
Vidua macroura	Whydah, Pin-tailed	-	-	Protected
Vidua regia	Whydah, Shaft-tailed	-	-	Protected
Zosterops pallidus	White-eye, Orange River	-	-	Protected
Zosterops virens	White-eye, Cape	-	-	Protected







APPENDIX D

Herpetofauna potentially occurring in the study area.





Amphibians					
Scientific Name	Common Name	IUCN – Regional Status	Northern Cape – Protected Species (2009)		
Amieta angolensis	Common River Frog		Protected		
Amieta fuscigula	Cape River Frog		Protected		
Amietophrynus garmani	Eastern Olive Toad		Protected		
Amietophrynus gutturalis	Guttural Toad		Protected		
Amietophrynus poweri	Western Olive Toad		Protected		
Breviceps adspersus	Bushveld Rain Frog		Protected		
Cacosternum boettgeri	Boettger's Caco		Protected		
Kassina senegalensis	Bubbling Kassina		Protected		
Pyxicephalus adspersus	Giant Bullfrog	Near Threatened	Specially Protected		
Schismaderma carens	Red Toad		Protected		
Tomopterna cryptotis	Tremolo Sand Frog		Protected		
Tomopterna tandyi	Tandy's Sand Frog		Protected		
Vandijkophrynus gariepensis	Karoo Toad		Protected		
Xenopus laevis	Common Platanna		Protected		

Reptiles

Scientific Name	Common Name	IUCN – Regional Status	NEMBA TOPS List (2013)	Northern Cape – Protected Species (2009)
Acontias kgalagadi kgalagadi	Kgalagadi Legless Skink	-	-	-
Afrotyphlops bibronii	Bibron's blind snake	-	-	-
Agama aculeata aculeata	Western Ground Agama	-	-	-
Agama atra	Southern Rock Agama	-	-	-
Aparallactus capensis	Blck-headed Centipede- eater	-	-	-
Aspidelaps scutatus scutatus	Common Shield Cobra	-	-	-
Atractaspis bibronii	Bibron's Stiletto Snake	-	-	-
Atractaspis duerdeni	Duerden's Stiletto Snake	-	-	-
Bitis arietans arietans	Puff Adder	-	-	-
Bitis caudalis	Horned Adder	-	Protected	-
Boaedon capensis	Common House Snake		-	-
Chamaeleo dilepis dilepis	Common Flap-neck Chameleon	-	-	-
Chamaeleo namaquensis	Namaqua Chameleon	-	-	Specially Protected
Chondrodactylus angulifer	Common Giant Gecko		-	-
Chondrodactylus bibronii	Bibron's Gecko		-	-
Colopus wahlbergii wahlbergii	Kalahari ground Gecko	-	-	-
Dasypeltis scabra	Rhombic Egg-eater	-	-	Protected
Dispholidus typus	Boomslang	-	-	-
Gerrhosaurus flavigularis	Yellow-throated Plated Lizard	-	-	-
Heliobolus lugubris	Bushveld Lizard		-	Protected
Homopus fermoralis	Greater Dwarf Tortoise	-	-	-
Karusasaurus polyzonus	Southern Karusa Lizard	-	-	-
Leptotyphlops scutifrons	Peter's Thread Snake	-	-	-
Lycophidion capense capense	Cape Wolf Snake	-	-	Protected
Lygodactylus capensis capensis	Common Dwarf Gecko	-	-	-





Reptiles				
Meroles squamulosus	Savanna Lizard	-	-	Protected
Meroles suborbitalis	Spotted Desert Lizard	-	-	Protected
Monopeltis infuscata	Dusky Worm Lizard	-	-	-
Monopeltis mauricei	Maurice's Worm Lizard	-	-	-
Naja nigricincta	Black Spitting Cobra	-	-	-
Naja nivea	Cape Cobra	-	-	-
Nucras intertexta	Spotted Sandveld Lizard	-	-	Protected
Pachydactylus capensis	Cape Gecko	-	-	-
Pachydactylus rugosus	Common Rough Gecko	-	-	-
Pedioplanis lineoocellata lineoocellata	Spotted Sand Lizard	-	-	Protected
Pedioplanis namaquensis	Namaqua Sand Lizard	-	-	Protected
Pelomedusa subrufa	Marsh Terrapin	-	-	-
Philothamnus semivariegatus	Spotted Bush Snake	-	-	Protected
Prosymna sundervallii	Sundevall's Shovel-Snout	-	-	Protected
Psammobates oculifer	Serrated Tent Tortoise	-	-	Protected
Psammophis brevirostris	Short-snouted Grass Snake	-	-	-
Psammophis trinasalis	Fork-marked sand snake	-	-	-
Pseudaspis cana	Mole Snake	-	-	Protected
Ptenopus garrulous garrulus	Common Barking Gecko	-	-	-
Python natalensis	Southern African Python	-	Protected	Specially Protected
Rhinotyphlops lalandei	Delalande's Beaked Blind Snake	-	-	
Stigmochelys pardalis	Leopard Tortoise	-	-	Protected
Telescopus semiannulatus semiannulatus	Eastern Tiger Snake	-	-	-
Trachylepis capensis	Cape Skink	-	-	-
Trachylepis occidentalis	Western Three-stripped Skink	-	-	-
Trachylepis punctatissima	Speckled Rock Skink	-	-	-
Trachylepis punctulata	Speckled Sand Skink	-	-	-
Trachylepis spilogaster	Kalahari Tree Skink	-	-	-
Trachylepis sulcata sulcata	Western Rock Skink	-	-	-
Trachylepis variegata	Vargiegated Skink	-	-	-
Varanus albigularis albigularis	Southern Rock Monitor	-	-	Protected
Xenocalamus bicolor bicolor	Bicoloured Quill-snouted snake	-	-	-
Zygaspis quadrifrons	Kalahari Dwarf Worm Lizard	-	-	-
Source: Bates et al. (2014)				





APPENDIX EDocument Limitations





DOCUMENT LIMITATIONS

DOCUMENT LIMITATIONS

This Document has been provided by Golder Associates Africa Pty Ltd ("Golder") subject to the following limitations:

- i) This Document has been prepared for the particular purpose outlined in Golder's proposal and no responsibility is accepted for the use of this Document, in whole or in part, in other contexts or for any other purpose.
- ii) The scope and the period of Golder's Services are as described in Golder's proposal, and are subject to restrictions and limitations. Golder did not perform a complete assessment of all possible conditions or circumstances that may exist at the site referenced in the Document. If a service is not expressly indicated, do not assume it has been provided. If a matter is not addressed, do not assume that any determination has been made by Golder in regards to it.
- iii) Conditions may exist which were undetectable given the limited nature of the enquiry Golder was retained to undertake with respect to the site. Variations in conditions may occur between investigatory locations, and there may be special conditions pertaining to the site which have not been revealed by the investigation and which have not therefore been taken into account in the Document. Accordingly, additional studies and actions may be required.
- iv) In addition, it is recognised that the passage of time affects the information and assessment provided in this Document. Golder's opinions are based upon information that existed at the time of the production of the Document. It is understood that the Services provided allowed Golder to form no more than an opinion of the actual conditions of the site at the time the site was visited and cannot be used to assess the effect of any subsequent changes in the quality of the site, or its surroundings, or any laws or regulations.
- v) Any assessments made in this Document are based on the conditions indicated from published sources and the investigation described. No warranty is included, either express or implied, that the actual conditions will conform exactly to the assessments contained in this Document.
- vi) Where data supplied by the client or other external sources, including previous site investigation data, have been used, it has been assumed that the information is correct unless otherwise stated. No responsibility is accepted by Golder for incomplete or inaccurate data supplied by others.
- vii) The Client acknowledges that Golder may have retained sub-consultants affiliated with Golder to provide Services for the benefit of Golder. Golder will be fully responsible to the Client for the Services and work done by all of its sub-consultants and subcontractors. The Client agrees that it will only assert claims against and seek to recover losses, damages or other liabilities from Golder and not Golder's affiliated companies. To the maximum extent allowed by law, the Client acknowledges and agrees it will not have any legal recourse, and waives any expense, loss, claim, demand, or cause of action, against Golder's affiliated companies, and their employees, officers and directors.
- viii) This Document is provided for sole use by the Client and is confidential to it and its professional advisers. No responsibility whatsoever for the contents of this Document will be accepted to any person other than the Client. Any use which a third party makes of this Document, or any reliance on or decisions to be made based on it, is the responsibility of such third parties. Golder accepts no responsibility for damages, if any, suffered by any third party as a result of decisions made or actions based on this Document.

GOLDER ASSOCIATES AFRICA (PTY) LTD

document2



As a global, employee-owned organisation with over 50 years of experience, Golder Associates is driven by our purpose to engineer earth's development while preserving earth's integrity. We deliver solutions that help our clients achieve their sustainable development goals by providing a wide range of independent consulting, design and construction services in our specialist areas of earth, environment and energy.

For more information, visit golder.com

Africa + 27 11 254 4800
Asia + 86 21 6258 5522
Australasia + 61 3 8862 3500
Europe + 44 1628 851851
North America + 1 800 275 3281
South America + 56 2 2616 2000

solutions@golder.com www.golder.com

Golder Associates Africa (Pty) Ltd.
P.O. Box 6001
Halfway House, 1685
Building 1, Maxwell Office Park
Magwa Crescent West
Waterfall City
Midrand, 1685
South Africa
T: [+27] (11) 254 4800

